

GLANCE

FREE Visitor Guide

2020/21



a Great Lighthouses of Ireland holiday





discover norther<mark>ni</mark>reland







.com

YourDailyAdventure.com

an Amazing Holiday Break at a




Take our **2-minute** online feedback survey, and you could win this fantastic prize.

This Daily Adventure guide provides you with lots of great ideas on things to do, see and enjoy during your Ireland holiday. We encourage and welcome reader feedback and, therefore, if you take our 2-minute **online survey** you will have a chance of winning a wonderful Lighthouse Holiday Break for up to 5 people sharing at a choice of locations around Ireland.

Take the Survey and Win

Our feedback survey will take you no more than 2 minutes to complete, and you can do so online via www.YourDailyAdventure.com/enter, OR you can scan the QR code above.

You must complete the online survey no later than Friday, October 9, 2020.



The Prize A Stay at an Amazing Irish Lighthouse

Great Lighthouses of Ireland features 14 amazing lighthouses perched high in dramatic locations around Ireland's stunning coastline. They are wonderful to visit, and visitors can also stay at eight of these lighthouses.

See www.GreatLighthouses.com.

The lucky winner, selected from those completing our survey, will get to enjoy an exhilarating 3-night stay, for up to 5 people sharing, at their choice of lighthouse locations. The prize break must be availed of within 12 months of winning.






Visitor Information Providers

Great Lighthouse of Ireland

IEAD





10 posters to be won

Every entry will be entered in a draw to win one of 10 fabulous posters by award-winning author and illustrator, Roger O'Reilly. The collection of almost 90 lighthouses of Ireland is available on www.IrelandPosters.ie As shown here the posters capture the uniqueness of each lighthouse setting. They are great for framing and bring wild and natural Ireland into any room where they hang.

Winners of the posters will also be selected on Friday, October 16, and they can select which lighthouse poster they wish to receive as their prize from IrelandPosters.ie.

Terms and Conditions

- You must be aged 18 or over to participate.
- The survey must be completed online no later than Friday, October 9, 2020.
- The survey may only be completed once. Entering more than once will disqualify from the opportunity to win the prize.
- One lucky winner will be selected from the survey returns and will be selected on Friday, October 16, 2020.
- The '3-night Lighthouse Holiday Break' must be availed of within 12 months of winning the prize (dates subject to availability at the selected lighthouse).





Welcome to Ireland's North



Contents





Ireland's North has an enormous energy about it and offers the visitor truly authentic and rewarding experiences. You will find that whatever you seek for a great day out is always close by.

This free publication aims to enhance your visitor experience by providing you with information on just some of the managed visitor attractions and places of interest open to the public for you to enjoy during your visit.

From natures' great coastal attractions, like the Giant's Causeway, to more relaxing country parks. Industrial heritage, social history, architectural splendour, superb beaches, and intriguing museums are all available for exploration.

Plenty of choice

Variety is the essence of a good holiday and Ireland's North certainly provides a wide range of attractions and visitor experiences to choose from.

Detailed information is included on each attraction and visitor experience including eircodes and sat nav co-ordinates, opening times and admission rates.

Enjoy!

Finally, we do hope that you take the time to explore the rich heritage and delights of this wonderful region of Ireland and that your 'Daily Adventure' is a rewarding and enjoyable one.

Guides for other regions in Ireland are widely available.

We would welcome your feedback on the guide to info@glancepromotions.ie





Publisher, John Rice. Published by Glance Promotions, Tipperary, Ireland. Tel: 061-338588, info@glancepromotions.ie www.glancepromotions.ie Design: OpticNerve.ie

Associate Member of







Visitor Information Providers

Titanic Belfast

Titanic Quarter, Belfast City

Eritage**island**

Contact

Titanic Belfast, 1 Olympic Way Queen's Road, Titanic Quarter Belfast, BT3 9EP Tel: 028 9076 6386 Intl: +44 28 9076 6386 welcome@titanicbelfast.com www.titanicbelfast.com

Location

Approaching Belfast on the M1 or M2, follow the signs to Belfast City Airport M3, taking the first exit for Titanic Quarter

SatNav: Latitude/Longitude 54.6083, -5.9097

Opening Times

Jan to Mar: 10:00–17:00h every day (last slot 15:15h) April to May: 09:00–18:00h every day (last slot 16:15h) June to August: 08:30–19:00h every day (last slot 17:15h) Sept: 08:30–18:00h every day (last slot 16:15) Oct to Dec: 10:00–17:00h every day (last slot 15:15h)

Admission Rates

Ticket price available online

Information

The Pantry, Galley Café and Hickson's Point offer a wide range of hearty menu options featuring the very best of Northern Irish produce. Titanic Store offers an exclusive range of clothing, gifts and unique memorabilia

Parking

Parking available, secure underground parking spaces. Parking charges apply, see website for more details





The birthplace of Titanic

Titanic Belfast, a World Leading Tourist Attraction, is only 90 minutes away from Dublin and a must-see for visitors to Ireland.

Located on the spot where the famous ship was designed and launched, it's nine interpretive and interactive galleries tell the story of the Titanic, from her conception in Belfast in the early 1900s, through her construction and launch, to her famous maiden voyage and tragic end.

Take the Discovery Tour and explore hidden treasures and walk in the footsteps of the men that built Titanic. The award-winning walking tour showcases the recently revamped Harland & Wolff Drawing Offices, where the ships were designed, the slipways where the ship was launched and Titanic Belfast's iconic structure.

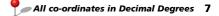
Guests can delve deeper and jump on board the SS Nomadic, the last remaining White Star Line vessel and the biggest Titanic artefact in the world. Famous as a tender for Titanic. and a quarter of her size in every dimension, quests can marvel at the original ornate doors, panels, plasterwork and staircases that greeted first and second class passengers on board, as well as see what life was like for the crew. It is now integrated in Titanic Belfast's ticket price. To book, visit www.titanicbelfast.com

Want to become a Titanorac?

Want to know more Titanic facts than you could ever have imagined? There's no more authentic place—and no better place—to experience the Titanic story than at Titanic Belfast.

The nine-gallery interactive attraction which is housed inside one of the world's most revered architectural wonders, appeals to visitors of all ages. It's interactive galleries, telling the story of Titanic from her birth to her tragic demise more than 100 years ago, overlooks the very slipway on which the great liner was built. For more information check out www.titanicbelfast.com

Map of attractions / entertainments, see pages 4 and 5





HMS Caroline

Titanic Quarter, Belfast City

A unique Survivor



Based in Belfast's famous Titanic Quarter, HMS Caroline is a First World War-era naval ship now restored as a must-see floating museum with an amazing story to tell.

Be immersed in life aboard this unique vessel—lone survivor of history's greatest naval engagement... the Battle of Jutland! Enjoy the new quayside visitor centre dedicated to telling the personal stories of those who served on the 'Carry'. Then step aboard to see a powerful film on the drama of Jutland and experience

impressively restored cabins and deck areas as well as an array of state-of-the-art interactive exhibits.

Soak up the atmosphere as you find out about communication at sea in the Signal School, and continue to the Torpedo School before finishing your visit at the authentic galley café.

/isiting

Contact

HMS Caroline Alexandra Dock, Titanic Quarter Belfast, BT3 9DT Tel: 028 9045 4484 Intl: +44 28 9045 4484 info.caroline@nmrn.org.uk www.nmrn.org.uk

Location

Belfast

Approaching Belfast on the M1 or M2 follow the signs to Belfast City Airport (M3) and take the first exit for Titanic Quarter

SatNav: Latitude/Longitude 54.6134, -5.9024

Opening Times Open Daily 10:00–17:00h Last admission 16:00h

Admission Rates Ticket prices available online

Information Café and shop on board

Parking Car and coach parking available

Belfast City Hall

Belfast City

Located in the heart of Belfast City

This iconic Portland stone and copper-domed buiding completed in 1906, was built as a symbol of Belfast's new city status. The interior has a number of notable features including The Porte-Cochère and Grand Entrance, The Grand Staircase, The Reception Room and The Great Hall.

In the grounds of City Hall visit the Titanic Memorial Gardens which host the Titanic Monument. The Memorial Garden was officially opened in 2012, the 100th anniversary of the Titanic sinking. The garden's memorial plinth supports 15 bronze plaques which list, in alphabetical order, the names of 1,512 people who perished on RMS Titanic. The City Hall's east wing on the ground floor has been completely renovated to facilitate a visitor exhibition stretching over 16 separate rooms, offering a journey from the city's past to present.



Visiting

Contact

Belfast City Hall Donegall Square, Belfast BTI 5GS Tel: 028 9032 0202 Intl: +44 28 9032 0202 www.belfastcity.gov.uk

Location Located on Donegall Square, Belfast City Centre

SatNav: Latitude/Longitude 54.5967, -5.9300

Opening Times Mon to Fri 09:00–17:00h Sat & Sun 10:00–17:00h (Times subject to change)

Admission Rates Free admission, public tours are free of charge, donations welcome

Information

Visitor exhibition time slots are offered every 15 minutes. Lunch \$ refreshments available in The Bobbin coffee shop

Parking City Centre Car-parks

It is always recommended to check Admission Rates and Opening Times before travelling

Belfast City Sightseeing

Belfast City

Don't miss a thing with a Hop-on Hop-off tour

Providing you with a comprehensive look at Belfast city and allowing you to explore every area and district of this unique place. Tours operate seven days per week and tickets are valid for 24 hours for one day pass holders or 48 hours if you purchase the two day ticket option.

If you do not Hop-on / Hop-off the tour lasts approx 1 hour 30 minutes.

Tours depart from Castle Place in Belfast city centre but you can join the tour from any stop along the route. The tour offers a multi-lingual service available



in six languages including, English, French, Spanish, Italian, German and Mandarin.

Day tours available from Belfast to Giant's Causeway and Game of Thrones Tour visit www.irishtourtickets.com for further information.

Visiting

Contact

Belfast City Sightseeing Booking Office 10 Great Victoria Street Belfast, BT2 7BA Tel: 028 9032 1321 Intl: +44 28 9032 1321 info@citysightseeingbelfast.com www.belfastcitysightseeing.com

Location

There are 23 Hop-on/Hop-off bus stops. Stop 1: Castle Place (Outside Office shoe shop) See website for the full list

SatNav: Latitude/Longitude Castle Place: 54.5995, -5.9294

Opening Times

Tours available 7 days a week
Admission Rates


Single day tickets: Adult £12.50, Child (U15) £6, Family (2+3) £31 Two day tickets: Adult £14, Child (U15) £7.50, Family (2+3) £35 Discounts available if booking online

Information

Multi-lingual services available Join the tour at any of the stops

Parking

Paid on street parking available Castle court car parking is the closest car parking to the first stop



Crumlin Road Gaol

Belfast City

Explore over 150 years of history



Crumlin Road Gaol first opened its gates to prisoners in 1846 and was a fully operational prison, only closing its doors in 1996. During that time the Gaol housed murderers, suffragettes, loyalist and republican prisoners. It has witnessed births, deaths and marriages, as well as executions, escapes, hungerstrikes and riots.

On your 75 minute guided tour you will be taken through the years and experience what life was like for those imprisoned in "The Crum". Step into the Circle and see each of the 4 wings radiate out. Explore C-Wing and see what prison conditions were like throughout the Gaol's history, you will also make the journey through the Tunnel that connects the Gaol and the Courthouse. Visit the Condemned Man's Cell and Execution Chamber, and finally, visit the Grave Site where many of the executed men still remain to this very day.

Visiting

Contact

Crumlin Road Gaol 53-55 Crumlin Road Belfast, BT14 6ST Tel: 028 9074 1500 Intl: +44 28 9074 1500 Intl: +44 28 9074 1500 info@crumlinroadgaol.com www.crumlinroadgaol.com

Location

From M1 & M2 motorways follow directions to Clifton street and follow signs for Crumlin Road Gaol

SatNav: Latitude/Longitude 54.6089, -5.9422

Opening Times Open 7 days a week Guided tours from 10:00–16:30h

Admission Rates

Adult £12, Child (5–15yrs) £7.50 (U5) Free, Senior/Student £10 Family (2+2) £30 Pre-book online for discount!

Information

Gift shop stocking full range of locally sourced gifts and memorabilia. Coffee Shop open daily Licensed restaurant Cuffs Bar & Grill Regular jail themed live music events—full listings online

Parking On-site car parking available

Map of attractions / entertainments, see pages 4 and 5



St. Anne's Cathedral

Belfast City

Hope in the City



In the heart of the city of Belfast, St. Anne's Cathedral has stood for over 100 years as a place of Christian worship.

There are beautiful works of art to be seen: mosaics, textiles, carvings and many historical artifacts. It possesses an uncluttered spaciousness that draws us into the awe and wonder of the greatness of God.

The Cathedral welcomes tourists, pilgrims, regular worshippers, or merely those seeking a quiet place to ponder alone. The ticket price includes a guide book and volunteer stewards are on hand to offer information and guided tours on request.

Visiting

Contact

St. Anne's Cathedral Donegall Street, Belfast, BTI2 2HB Tel: 028 9032 8332 Intl: +44 28 9032 8332 www.belfastcathedral.org

Location City Centre

SatNav: Latitude/Longitude 54.6028, -5.9284

Opening Times Mon to Sat 09:00–17:00h Sun 13:00–15:00h Sunday Services 11:00 & 15:30h

Admission Rates Adult £5, Student/Senior £4 Child (5–12 yrs) £3, Family (2+2) £12 Guided tours £6

Parking

The Cathedral car park is conveniently located within the Cathedral Quarter in the City Centre



St. George's Market

Belfast City

One of Belfast's oldest attractions



Built between 1890 and 1896 this is one of the best markets in the UK and Ireland. It has been selected for numerous local and national titles and awards for its fresh, local produce and great atmosphere. It holds a weekly market on Friday, Saturday & Sunday. It also hosts a range of events throughout the year. Variety Market on Friday offers over 240 stalls selling a variety of products including: fruit, vegetables, antiques, books, clothes and fish.

City Food and Craft Market on Saturday offers a huge range of local, continental

and specialty foods as well as handmade crafts, flowers, plants and local photography, pottery, glass and metal work.

Sunday Market is a mixture of the Friday and Saturday markets with a special emphasis on local arts and crafts. You can also expect live music from local bands.

Visiting

Contact

Belfast

St. George's Market 12-20 East Bridge Street Belfast, Antrim, BTI 3NQ Tel: 028 9043 5704 Intl: +44 28 9043 5704 markets@belfastcity.gov.uk

Location

Opposite the Belfast Waterfront. You can access it via Oxford Street, May Street and East Bridge Street

SatNav: Latitude/Longitude 54.5957, -5.9197

Opening Times

Friday Variety Market 06:00–15:00h Saturday Food & Craft Market 09:00–15:00h Sunday Variety, Food & Craft Market 10:00–16:00h

Parking

There is a range of multi-story car parks close to St. George's Market including: Waterfront Hilton, Lanyon Place and Victoria Square



The Great Light & Titanic Walkway

NG III

Belfast Citv

©Titanic Foundation

A world of maritime history

Dive into Belfast's seafaring history and have a fun day out exploring the Maritime Mile. Start at the historic Clarendon Dock and Sailortown, make your way up to the Big Fish, across the Lagan Footbridge and through Titanic Quarter, taking in some of the city's greatest attractions.

Make sure you visit the Great Light, located on the Titanic Walkway, which connects the Titanic and Olympic Slipways to HMS Caroline and the Thompson Dock. There are lots of fantastic scenic viewpoints of the port along the way.

The Great Light is one of the largest and most breath-taking optics ever built! This optic gave Mew Island Lighthouse on the Copeland Islands the traditional revolving light and helped to quide seafarers to and from Belfast Lough until 2014. The light was moved from Mew Island in 2014 as the lighthouse was modernised and converted to solar power.

Prepare to be fascinated by this unique sight as the Great Light is over 130 years old, weighs 10 tonnes and stands at seven metres tall! It hosts huge Fresnel Hyper-Radical lenses meaning it has one of the strongest lighthouse beams ever to shine!

While the Great Light is no longer aiding mariners, it has taken on a new role, that of bringing to life the story of lighthouses, their technological developments, and their lightkeepers and allowing visitors to immerse themselves in a little bit of maritime history.

For more information on Ireland's lighthouses experiences visit www.greatlighthouses.com



10

Contact

The Great Light & Titanic Walkway Titanic Quarter Belfast, BT3 9EP Tel: 028 9073 0490 Intl: +44 28 9073 0490 greatlighttq.org/visit/enquiries/ www.greatlighttg.org

Location

Located on Victoria Wharf SatNav: Latitude/Longitude 54.6018,-5.9086 **Opening Times**

All year

Admission Rates Free

Information

Cafés, bars and shops all located within easy walking distance Various community events along the waterside throughout the year Adventure .COM



Map of attractions / entertainments, see pages 4 and 5

All co-ordinates in Decimal Degrees 11



Ulster Museum

Belfast City

Come face to face with dinosaurs, meet an Egyptian Mummy and see modern masterpieces with a visit to the Ulster Museum. As Northern Ireland's treasure house of the past and present, the museum is home to a rich collection of art history and natural sciences, impressive galleries,



eritage**island**

interactive discovery zones and is free to all visitors. Museum Highlights: Troubles and Beyond Exhibition, Changing Views Exhibition and Elements Exhibition.

Visiting

Ulster Museum Botanic Gardens, Belfast, H12 X977 Tel: 028 9044 0000 Intl: +44 28 9044 0000 Intl: +44 28 9044 0000 info@nmni.com www.nmni.com

SatNav: Latitude/Longitude 54.5822, -5.9357

Opening Times

Open year round. Tue to Sun 10:00– 17:00h. Closed Mondays except Bank Holidays

Admission Rates

Parking

Limited on-street parking. Park & Ride facilities at Bridge End, York Street, Blacks Road and Sprucefield



Antrim Castle Gardens

Antrim, Co. Antrim

A restored late 17th century Anglo-Dutch water garden with ponds, long canals, a large Parterre, Wilderness, an ancient Norman motte and buildings, including a Barbican Gate Lodge and Clotworthy House–a coach yard and stable block in a Dutch style built in the 1840's. New visitor facilities include a Garden Coffee Shop, Gift Shop, and Oriel Gallery.



HeritagelsLAND

Visiting

Contact

Antrim Castle Gardens Randalstown Road, Antrim Co. Antrim, BT41 4LH Tel: 028–9448 1338 Intt: +44 (0)28 9448 1338 clotworthy.reception@ antrimandnewtownabbey www.antrimandnewtownabbey.gov.uk/ visitors

SatNav: Latitude/Longitude 54.7180, -6.2263

Opening Times Open year round. Mon, Wed & Fri 09:00–17:00h Tue & Thurs 09:00– 21:30h, Sat & Sun 10:00–17:00h Closed Jul 12, Dec 25 & 26 and Jan 01

Admission Rates Free admission

Parking Free onsite parking

Flame Gasworks

Carrickfergus, Co. Antrim

Flame Gasworks is Ireland's sole surviving gasworks and the largest in Western Europe. It opened in 1855 and supplied Carrickfergus with coal gas until 1967. It closed in 1987 but was restored by Carrickfergus Gasworks Preservation Society as a visitor attraction in 2002. View the 36 retorts, ascend the gasholder, and browse the collection of appliances. A fascinating visit – guaranteed!





Flame Gasworks Museum, 44 Irish Quarter West, Carrickfergus, Co. Antrim, BT38 8AT Tel: 028 9336 9575 Init: +44 28 9336 9575 info@flamegasworks.co.uk www.flamegasworks.co.uk

SatNav: Latitude/Longitude 54.7145, -5.8117

Opening Times

May to Aug: Daily (except Sat), 14:00– 17:00h. Sept: Mon to Fri 14:00–17:00h Open by appointment at all other times Last tour 16:00h

Admission Rates Free, donations welcome

Information

Guided Tours, Exhibition, Toilets, Wheelchair friendly, Disabled parking, Meeting room, Shop, Research library **Parkina**

Public car park at Carrickfergus Castle

Causeway

Coastal

Route

Andrew Jackson Cottage & US Rangers Centre

The set of

Carrickfergus, Co. Antrim

The Ulster American and Ulster Scots connection



A traditional thatched cottage built in the 1750s by the Donaldson family and lived in by them until 1979. It has been restored to its original state including an open fireplace with a daub and wattle canopy and hanging crane. The interior includes a dresser, sponge wear crockery and iron pots and griddles. The centre has an impressive exhibition on the life and career of Andrew Jackson (1767-1845) 7th President of the United States of America whose parents emigrated from here in 1765. The US Rangers Centre is located on-site, a museum

Causeway Coastal

dedicated to the men of the first battalions of the elite American Army Unit the "US Rangers" that was first 'activated' in Carrickfergus in 1942. The display includes documents, uniforms and photographs and other material detailing this famous combat unit.

Visiting

Contact

Andrew Jackson Cottage and US Rangers Centre 2 Boneybefore Carrickfergus Co. Antrim BT38 7EQ Tel: 028 9335 8241 Int: +44 28 9335 8241 www.midandeastantrim.gov.uk

Location

Carrickfergus

Located 1 mile from Carrickfergus, off the Larne Road-Donaldson's Avenue

SatNav: Latitude/Longitude 54.7227, -5.7835

Opening Times Open Wed to Sun 11:00–15:00h

Admission Rates Free admission

Information Guided tours available (must be prebooked) Café on-site





Enjoy a day at the beach



With such an extensive coastline around Ireland's North, you would expect to find quality beaches... and you won't be disappointed. The naturally stunning formations of the coastline provide long stretches of golden sand and impressive sand dunes.

With several beaches meeting the Blue Flag standard you are

certain to never be far away from a great day out at the beach. The miles of beaches are great for swimming, exploring rock pools and all sorts of beach fun. There are plenty of water activities to be enjoyed from subaqua, sailing, diving,

water skiing, rowing, canoeing, land yachting and surfing. Go dolphin or whale watching or relax with the many boat experiences and cruises available. If you enjoy the great outdoors, there's no better place for a holiday or a day out. There's so much to see and do!

Visiting



For up-to-date listings of current Blue Flag Beaches please drop into any visitor information centre www.blueflag.org

SatNav: Latitude/Longitude

Northern Ireland Ballycastle: 55.2047, -6.2311 Ballyronan Marina: 54.7092, -6.5295 Bangor Marina: 54.6642,0-5.6695 Carrickfergus Marina: 54.7111. - 5.8142 Cranfield West: 54.0303, -6.0739 Downhill: 55.1663, -6.8214 Magilligan, Benone Strand: 55.1871, -6.9576 Murlough: 54.2570, -5.8450 Portrush: 55.1981, -6.6592 Portstewart: 55.1719, -6.7272 Tyrella Beach: 54.2536, -5.7469 Whiterocks: 55.2073, -6.6587 Louth Clogherhead: 53.7991, -6.2615 Port Lurganboy: 53.8270, -6.2702 Shellinghill/Templetown: 53.9787, -6.1586

Map of attractions / entertainments, see pages 4 and 5





Glenoe Waterfall

Gleno, Co. Antrim

A beautiful waterfall nestling in the glens of Antrim. Located only a short stroll (100m) from the charming village of Gleno, steps and paths wind around a small glen with one of the most picturesque waterfalls in Northern Ireland. Don't miss this favourite photographic location.



isiting

Contact

Glence Waterfall Waterfall Road, Gleno Co. Antrim, BT40 3LE Tel: 028 9064 7787 Intl: +44 (0)28 9064 7787 www.nationaltrust.org.uk

SatNav: Latitude/Longitude 54.7995, -5.8324

Information Open year round Free admission 30 foot waterfall

Parking 2 small car parks accessible from B99

Mid & East Antrim Shaped by Sea & Stone

Islandmagee, Co. Antrim

Discover a region that has been Shaped by Sea & Stone located on the famous Causeway Coastal Route and home to The Gobbins Cliff Path and many Game of Thrones filming locations. The region offers great attractions and a range of experiences from Whiskey Tasting to blacksmithing. For food lovers try the award-winning beef & salmon at Glenarm Castle, locally produced craft beer at Hillstown Brewery or why not try the local delicacy, Lough Neagh eels?



eritageisland

Visiting

Contact The Gobbins 68 Middle Road, Islandmagee Co. Antrim, BT40 3SL Tel: 028 2563 5010 Intl: +44 (0)28 2563 5010 tourism@midandeastantrim.gov.uk www.shapedbyseaandstone.com

SatNav: Latitude/Longitude 54.7833, -5.7068

Opening Times Open year round: Please check website for details

Admission Rates Admission rates vary Parking

Parking Parking available at the various attractions

Carnfunnock Country Park

Larne, Co. Antrim

Whether it's adventure or escape you're looking for, there's something for everyone at Carnfunnock! Packed full of exciting attractions, the park offers panoramic views of the Antrim Coast thanks to its stunning location. You'll find over 191 hectares of mixed woodland, colourful gardens, walking trails, children's play park and weekend events.

Bookings welcome for the touring caravan park and campground.



Mid and East Antrim BC Coast Road, Larne, Co. Antrim, BT40 2DG Tel: 028 2826 2471 Inti: +44 28 2826 2471 carnfunnockreception@ midandeastantrim.gov.uk www.carnfunnock.co.uk

SatNav: Latitude/Longitude 54.8909, -5.8452

Dpening Times Open Year Round Spring/Summer 09:00-dusk (21:00 Jul ξ Aug). Autumn/Winter 09:00-16:30 Subject to weather conditions Closed Dec 25

Admission Rates Entry free—small charge for some activities

Parking Parking charges apply at certain times. See website for further details.

It is always recommended to check Admission Rates and Opening Times before travelling

Gracehill Village

The set of

Gracehill Village, Co. Antrim

Northern Ireland's first Conservation Area

In 1765 Gracehill was founded by the Moravians, it is a village in County Antrim, Northern Ireland. It is Northern Ireland's First Conservation area.

Today the village is very reminiscent of what it was like in the 18th century with the layout of buildings and the unique Georgian style of architecture remaining the same

In the centre of the village the Moravian Church can be found, facing the square and flanked by the Manse and the Warden's House. The burial ground, also known as "Gods Acre" can be reached from the Brothers and Sisters Walks, on either side of the Church. These burial grounds are still in use today.

In 1975 Gracehill was designated a Conservation Area, it has also won many awards including the Europa Nostra Award.





Ballymena and is in the townland of Ballykennedy. It is part of the Borough of Ballymena

SatNav: Latitude/Longitude 54.8545, -6.2763

Information Restaurants & Shop



Parking Yes

Causeway Coastal Route

Coleraine, Co. Londonderry

One of the World's Great Road Journeys

The Causeway Coastal Route from Belfast Lough to Lough Foyle is a kaleidoscope journey of natural wonders, a unique blend of majesty and outstanding beauty.

To travel along the Causeway Coastal Route is to experience one of the most dramatic drives in the world. It is now rated as one of the World's Great Road Journeys. Some 120 miles of stunning coastline will transport you past rugged and windswept cliffs, spectacular scenery and fabulous unspoilt beaches. It's a coastline sprinkled with historic castles, churches and forts. Many are now just ruins but each holds the memories of a mysterious

and heroic past.

The Causeway Coastal Route provides a journey of exploration, where imagination meets reality and where every village and town, castle and rocky shore are waiting to be discovered.



Visiting

Contact

Causeway Coast & Glens Borough Council Cloonavin, 66 Portstewart Road Coleraine, BT52 IEY Northern Ireland Tel: 028 7034 7034 Intl: :+44 28 7034 7034 www.visitcauseway.coastandglens.com www.causeway.coastandglens.gov.uk

Information

The Causeway Coastal Route is a way-marked 120 mile trail. Information available at all Tourist Information Centres



Map of attractions / entertainments, see pages 4 and 5



1



Rathlin West Light Seabird Centre

Co. Antrim

A Great Lighthouse of Ireland



Located on Rathlin Island, off the coast of Northern Ireland, Rathlin boasts three lighthouses including the unique Rathlin West Light, which is home to one of the largest seabird colonies in the UK. Every year thousands of seabirds return to breed here including guillemots, razorbills, kittiwakes, fulmars and puffins. The sights and sounds of so many seabirds at such close quarters is an experience you'll never forget. Known as Ireland's only 'upside down' lighthouse, be sure to take a tour of it and embrace the views from its cliff-face vantage point to get a real insight

into light keeping life.

Whether you're interested in wildlife, curious about engineering or history, or simply want to experience the wonder of this island—the RSPB team will help you get the most out of your visit.

To plan more visits to Great Lighthouses of Ireland see www.greatlighthouses.com

Giant's Causeway Visitor Experience

Bushmills, Co. Antrim

Unlock the mystery and stories of the landscape



The Giant's Causeway, Northern Ireland's UNESCO World Heritage Site, is a geological wonder - composed of over 40,000 interlocking basalt columns resulting from intense volcanic activity 60 million years ago. State of the art interpretation within the award winning Visitor Centre unlocks the mystery and stories of this amazing landscape and offers a glimpse into the wonder that is the Giant's Causeway. Visitors can explore way-marked trails and enjoy spectacular coastal scenery accompanied by an innovative outdoor audioquide and orientation information available in

eritageisland

a range of languages including English, French, German, Spanish, Italian, Dutch, Portuguese, Russian, Polish, Mandarin and Japanese.

Visiting

Contact

Rathlin Island

Rathlin West Light Seabird Centre Rathlin Island, Ballycastle Co. Antrim, BT54 GRT Tel: 028 2076 0062 Intl: +44 28 2076 0062 www.greatlighthouses.com www.rspb.org.uk/rathlinisland

10 10

Location Located on Rathlin Island

SatNav: Latitude/Longitude 55.3004,-6.2797

Opening Times

Open Apr 01 to Sept 13 Apr & Sept 11:00–16:00h May to Aug 10:00–17:00h Last admission is one hour before closing time

Admission Rates Adult £5 Child £2.50 RSPB Members Free

Information

Ferry: Ballycastle to Rathlin. Private bus from the harbour to the West Light or a hilly 4.5mile walk



Visiting

Contact

Bushmills

Giant's Causeway Visitor Experience 44 Causeway Road, Bushmills Co. Antrim BT57 8SU Tel: 028 2073 1855 Intt: +44 28 2073 1855 giantscausewaytic@nationaltrust.org.uk/ www.nationaltrust.org.uk/giantscauseway

Location On B147, 2mls from Bushmills village

SatNav: Latitude/Longitude 55.2408, -6.5116

Opening Times

Open year round Daily Jan to Mar 09:00–17:00h Apr, May & Oct 09:00–18:00h Jun to Sept 09:00–18:00h Nov & Dec 09:00–16:00h Visitor Centre closes Dec 24/25/26 Last entry to visitor centre Ihr before closing

Admission Rates Adult/Senior £13.50

Child/Student (U18) £6.75 Child (U5) Free, Family £33.75

Information Guided Tours, Café, Gift shop Interactive Exhibition

Parking Parking included in admission rates

Lough Foyle Ferry

Greencastle, Donegal



From the Wild Atlantic Way to the Causeway Coastal Route

Thanks to a 20-minute trip on the Foyle Ferry you have more time to visit the beaches along the North Antrim and North West coasts, each waiting to have sand castles built on them. There are also lots of real castles and scenery to admire including; Malin Head (the stunning most northerly point in Ireland); Horn Head (a Special Area of Conservation); Torr Head and of course Northbur, Glenveigh, Dunluce; Derry's City Walls and Mussenden Temple.

The Causeway Coast and Glens are home to several Game of Thrones filming including the Caves of Cushendun, Ballintoy Harbour and the Dark Hedges. Along the coast in Donegal, Malin Head is so breathtaking, Star Wars filmed the final sequence of "The Force Awakens" with



the re-appearance of Luke Skywalker in the final scene. The franchise returned to film again for "The Last Jedi".

The Foyle Ferry connects a plethora of new (and long established) brewing establishments and a multitude of terrific places to eat, drink and enjoy local hospitality. Surfers, golfers, cyclists, hill walkers, heritage fans and families looking for fun and adventure - all travel on the Foyle Ferry, which runs from June through to mid September.

All your summer relaxation and fun is catered for either side of Lough Foyle and beyond. Visit loughfoyleferry.com

Visiting

Contact

Lough Foyle Ferry The Pier Greencastle, Donegal F93 AH34 Tel: 074 938 1901 Int: +353 74 938 1901 www.loughfoyleferry.com

Location

Greencastle: Follow signs for Moville then Greencastle. Once you come into Greencastle village turn right onto the Pier. Eircode F93 AH34 Magilligan Point: From Coleraine, follow the A2 to point road, take the B202 to Magilligan Point BT49 0LR

SatNav: Latitude/Longitude Greencastle: 55.2033, -6.9875 Magilligan Point: 55.1871, -6.9577

Sailing Times

09:00-20:15h Please check website for up to date sailings

Fares

Car single: €17 / £15 Car return: €22 / £19 For all ticket types please check www.loughfoyleferry.com (Full pricelist is displayed on website) Tickets can be purchased on board the ferry



Spectacular scenery

It's officially summer when the Foyle Ferry is back on the water! Travelling from Magilligan Point, across Lough Foyle, to Greencastle in County Donegal, the Foyle Ferry connects the Wild Atlantic Way and the Causeway Coastal Route. The crossing is spectacularly beautiful from the shadows of Binevenagh Mountain to the Inishowen Peninsula.

Map of attractions / entertainments, see pages 4 and 5



17th Century Walls

Derry-Londonderry

A Step Back In Time

Take a step back in time and visit Derry-Londonderry where you will find a city crammed full of heritage and history.

This is the only remaining completely walled city in Ireland. The walls were built

in 1613-1618 as a defence for the early seventeenth century settlers from England and Scotland.

The walls provide a walkway around the inner city, are between 12 and 35 feet and are one of the greatest examples in Europe of Walled



Cities. This is truly a walled town that has preserved its Renaissance style street plan . The four original gates to the city were called Bishop's Gate, Ferryquay Gate, Butcher Gate and Shipquay Gate.



Ness Country Park

Derry-Londonderry

Nature at its best



Get away from the hustle and bustle of daily life and take a moment to savour all that nature has to offer. In the steep wooded Glen of Burntollet River, south west of Derry Londonderry lies Ness Country Park. Offering something for all nature lovers. With over 7km of stunning woodland and riverside walks all you need are walking shoes and a picnic! Be captivated by the stunning waterfall, observe the wildlife in their natural habitat or simply take time out to

enjoy the views, whatever your passion this park offers the perfect haven to relax an unwind.



Fanad Lighthouse

Fanad, Co. Donegal

A Great Lighthouse of Ireland



Standing between idyllic Lough Swilly and Mulroy Bay, Fanad Lighthouse has been voted one of the most beautiful lighthouses in the world.

With its location in the Donegal Gaeltacht (an Irish speaking area) on the eastern shore of the windswept Fanad Peninsula, it's little wonder that this lighthouse is a Wild Atlantic Way highlight.

Give yourself plenty of time to take in this coastal corner time to take in the sensational, rugged scenery and to really explore the wild and wonderful natural world around you. Lough Swilly, a glacial fjord, is regularly visited by whales, porpoises and dolphins.

Learn more about Fanad Lighthouse by taking a guided tour, during which you can climb to the top of the tower for spectacular 360 views of land and sea. There's a craft shop with a range of unique and local gifts and a café with a view that's hard to beat. Or to truly get away from it all, enjoy a relaxing stay at one of the characterful lightkeepers' houses.

To plan more visits to Great Lighthouses of Ireland see www.greatlighthouses.com

Visiting

Contact

Fanad

Fanad Lighthouse Fanad, Co. Donegal, F92 YC03 Tel: 083 809 1199 Intl: +353 83 809 1199 info@fanadlighthouse.com www.greatlighthouses.com www.fanadlighthouse.com

Location Located on the Eastern shore of Fanad Peninsula

SatNav: Latitude/Longitude 55.2761,-7.6319

Opening Times

Apr, May, June & Sept: Tues to Sun, 10:00–17:00h Jul & Aug: Open 7 days a week, 10:00–18:00h Oct to Mar: Limited opening hours. Please check website

Admission Rates Adult €10, Child €3, Child (U5) Free Family (2+2) €22, (2+3) €25

Information Online booking www.fanadlighthouse.com Children must be 1.2m to climb tower





Letterkenny, Co. Donegal

Conserving plants, animals and landscapes



Glenveagh National Park lies in the heart of the Derryveagh Mountains in the North-West of County Donegal. It is a remote and hauntingly beautiful wilderness of rugged mountains and pristine lakes. The Park, over 16,000 hectares is the former Glenveagh Estate, including most of the Derryveagh Mountains.

The wild setting around Lough Veagh hosts the largest herd of Red Deer in Europe and since 2001 is home to Ireland's only Golden Eagles.

The Castle is surrounded by extensive, ornate and renowned gardens, with a rich variety of

trees, shrubs and flowers from around the world.

There is a beautifully located tearoom in the castle courtyard open all year round, where one can enjoy delicious home baking freshly made in the castle kitchen.

Visiting

Contact

Glenveagh National Park Churchill, Letterkenny Co. Donegal, F92 P993 Tel: 076 100 2537 Int: +44 76 100 2537 glenveaghbookings@ahg.gov.ie www.glenveaghnationalpark.ie

Location

Letterken

24km north-west of Letterkenny and can be reached via the villages of Kilmacrennan or Churchill

SatNav: Latitude/Longitude 55.0595, -7.9393

Opening Times

The park is open all year round Visitor facilities: 09:00–17:00h

Admission Rates

National Park € Visitor Centre: Free Castle Tour: Adult €7, Senior/ Student/Child (6+yrs) €5, Family €15 Admission to castle is by guided tour only and takes aprox. 30mins

Parking On-site car park



Glebe House & Gallery (The Derek Hill Collection)

Letterkenny, Co. Donegal

A Regency House dated 1828, set in woodland gardens, decorated with William Morris textiles, as well as Islamic and Japanese art. The collection includes 300 works by leading 20th century artists; Picasso, Kokoshka and also Irish and Italian artists. Exhibitions are shown in the adjoining gallery. Access to ground floor of the Gallery for people with disabilities.



Visiting

Contact Glebe House and Gallery Churchill, Letterkenny

Churchill, Letterkenny Co. Donegal, F92 WP70 Tel: 074-913 7071 Intl: +353 74 913 7071 glebegallery@opw.ie www.heritageireland.ie

SatNav: Latitude/Longitude 54.9520, -7.7308

Opening Times Please see www.glebegallery.ie for detailed opening times

Admission Rates Adult €5, Senior €4 Child/Student €3, Family €13 Gallery Free of Charge

Parking Car & coach parking available

Newmills Corn & Flax Mills

Letterkenny, Co. Donegal

With the oldest surviving building said to be 400 years old this whole complex is an interesting reminder of a stage in the industrial development of Ireland, which has given way to a more sophisticated, but far less fascinating technology. Experience the pleasure of seeing one of the largest waterwheels in Ireland in action as it drives the machinery of the corn mill.



Visiting

Contact

Newmills Corn and Flax Mills Churchill Road, Letterkenny Co. Donegal, F92 F205 Tel: 074-912 5115 Intl: +353 74 912 5115 newmills@opw.ie www.heritageireland.ie

SatNav: Latitude/Longitude 54.9292, -7.8082

Opening Times May 21 to Sept 30 Daily 10:00–18:00h Last admission 45 mins before closing


Admission Rates Free of Charge

Parking Parking available

Donegal Castle

Donegal Town, Co. Donegal

Built by the O'Donnell chieftain in the 15th century this Castle has extensive 17th century additions. It is furnished throughout and includes Persian rugs and French tapestries. Information panels chronicle the history of the Castle owners from the O'Donnell chieftains to the Brooke family. Limited access for people with disabilities.



Visiting

Contact Donegal Castle Donegal Town Co. Donegal, F94 P996 Tel: 074-972 2405 Intl: +353 74 972 2405 donegalcastle@opw.ie www.heritageireland.ie

SatNav: Latitude/Longitude 54.6550, -8.1105

Opening Times Easter to mid-Sept, Daily 10:00–18:00h Mid-Sept to Easter, Thu-Mon 09:30–16:30h Last admission 45 mins before closing

Admission Rates Adult €5, Child/Student €3 Senior/Group €4, Family €13

Parking Car & coach parking available close to site

Slieve League Cliffs

I THE REAL PROPERTY.

Teelin, Co. Donegal

One of the highest and finest marine cliffs in Europe

Slieve League Cliffs, situated on the south west coast of Donegal, are one of the highest and finest sea cliffs in Europe.

At 601 metres (1,972 ft) views from here include Donegal Bay and surrounding counties Leitrim, Sligo and Mayo. To the west is the Atlantic Ocean, and North west is Rathlin O'Byrne Island and Glencolmcille. Nearby is Benbulbin with its megalithic tombs and mythical links to Finn McCool and the Fiona of old, and Knoch na Rí at Carrowmore where one of the largest and oldest known Neolithic cemeteries in Europe lies

The area is full of history, Inishmurry—home to early Celtic Christian monks, and the port of Killala in Mayo—scene of the French landings in 1798, the remains of Ade McBric's chapel—an early Christian monastic site, and ruins of the monks stone dwellings.

This is a sacred mountain, for over a thousand years there was a Christian pilgrimage, no doubt Slieve League was a sacred mountain before the Christians arrived here.

Please remember when visiting, not to disturb the monuments of Irish cultural heritage. There are no fences, so please respect the area.

If you wish to learn more, visit the Slieve League Cliffs centre.

Visiting

Contact

Slieve League Cliffs Teelin, Co. Donegal, F94 DH92 Tel: 074 973 9077 Intl: +353 74 973 9077 www.slieveleaguecliffs.ie

Location

Teelin

45 mins from Donegal Town on the N56 and R263 20 mins from Killybegs on the R263

SatNav: Latitude/Longitude 54.6343, -8.6460

Information Café & Craft Shop

Parking Car parking available





WILD ATLANTIC WAY

Waterworld & Bundoran Seaweed Baths

Bundoran, Co. Donegal

Ireland's premier indoor aqua playground

Waterworld is

Ireland's premier indoor aqua adventure playground. Enjoy the waves without the sand and the heat without the sunscreen! Recipients of the

Ireland Active "National Quality Standard" Award—ensuring your family experience will be of the highest standard!

"Fantastic Family Fun" Facilities;

- Four great Flumes—Whizzer, Tornado, Twister, and Gravity!
- Wave Pool & Slide Pool
- Rapids
- Multi-Lane Slide
- Pirate Ship
- Toddler Pool
- Aqua Slide
- And many more great Child friendly features!



Bundoran Seaweed Baths "A Natural, Healthy and Organic experience"

Nestled in the heart of the Wild Atlantic Way with stunning views of Donegal Bay. Enjoy a tranquil environment where you can soak away your aches and energise your body. Unwind in an individual or dual room with complimentary seaweed facemask. Complete your experience with a saltwater drench shower and post bath seaweed serum!

Visiting

Waterworld, Atlantic Way Bundoran, Co. Donegal, F94 DR9V Tel: 071 984 1172 Intl: +353 71 984 1172 info@waterworldbundoran.com www.waterworldbundoran.com

Location Sea Front Atlantic Way Bundoran

SatNav: Latitude/Longitude

Opening Times

Indoran

Easter Daily From Good Friday 12:00– 18:00h. April, May, Bank Hols (ROI) and first 2 weekends Sept June Mon to Fri 11:00–17:00h Sat to Sun 12:00–18:00h July E Aug Daily 10:00–18:00h Last entry 1 hour before closing

Admission Rates

Adult €13.50, Child(8–17yrs) €12.50 Child (3–7yrs) €11, Child (U3) Free Family Passes available. Groups €9.50 Senior €8. Additional needs €8 Carers go free. Parent/carer (8–12yrs) must sign consent form and leave contact details

Information Vending. Café facility Jul/Aug only

Parking

Seasonal paid parking on-site Free parking at West End Car Park

Blue Flag Beaches of Donegal

Enjoy a day at the beach



With such an extensive coastline around Donegal, you would expect to find quality beaches... and you won't be disappointed. The naturally stunning formations of the coastline provide long stretches of golden sand and impressive sand dunes.

With several beaches meeting the Blue Flag standard you are

certain to never be far away from a great day out at the beach. The miles of beaches are great for swimming, exploring rock pools and all sorts of beach fun. There are plenty of water activities to be enjoyed from subaqua, sailing, diving,

water skiing, rowing, canoeing, land yachting and surfing. Go dolphin or whale watching or relax with the many boat experiences and cruises available. If you enjoy the great outdoors, there's no better place for a holiday or a day out. There's so much to see and do!

Visiting

Contact

For up-to-date listings of current Blue Flag Beaches please drop into any visitor information centre www.blueflag.org

SatNav: Latitude/Longitude

Carrickfinn: 55.0438, -8.3401 Cluddff: 55.2859, -7.1651 Dowings: 55.1945, -7.8340 Fintra: 54.6523, -8.4951 Killahoey: 55.1885, -7.9553 Magherawardan: 55.1824, -7.6057 Marble Hill: 55.1771, -7.9024 Murvagh: 54.5945, -8.1646 Portnoo/Naran: 54.8400, -8.4631 Rathmullan: 55.1267, -7.5538 Rossnowlogh: 54.5510, -8.2111 Shroove: 55.2295, 6.9318

Adventure COM

Belleek Pottery

Belleek, Co. Fermanagh

[]eritageIsland

Award-Winning Visitor Attraction

Belleek Pottery Visitor Centre is a memorable experience, like no other. An awardwinning visitor attraction, it is Ireland's oldest working pottery. Visitors enjoy the combined presentation of industrial heritage, design and craftsmanship. Visitor Centre Guides will take you on a 30-minute pottery tour where you will see the 16 steps of how this world famous product has been created since 1857. Visitor participation is encouraged throughout the tour, glazing product and breaking imperfect pieces.

Children visiting Belleek enjoy following Bloomfields Trail. Called after John Caldwell Bloomfield, founder of Belleek Pottery, the trail has been developed to accommodate younger visitors to the pottery visitor centre telling the story of how the pottery is made using the character of Mr Bloomfield. Once your tour is complete you may have time to enjoy some refreshments in the restaurant where all food is served on Belleek Tableware. The restaurant overlooks the banks of Lough Erne. Finally, indulge in a little shopping from the vast range of specially designed products, many of which are handmade in Belleek.

On-site facilities include:

- Belleek Retail Showroom
- Belleek Self Service Restaurant (Seats 90)
- Pottery Museum of Belleek Artefacts
- Rose Isle Garden and Picnic Area
- Audio Visual Presentation available in 8 languages
- Bloomfield's trail animated Children's Tour
- ONE SIXTY photographic exhibition



4 star grading

The Northern Ireland Tourist Board have awarded the Belleek Pottery Visitor Centre a 4 star grading.

NITB's Quality Grading Scheme for Visitor Attractions is designed to provide visitors with quality grading information on Northern Ireland's tourist attractions, whilst assisting operators to maintain and continually improve the quality of their offering.

isiting

Contact Belleek Pottery Ltd, 3 Main Street, Belleek,Co. Fermanagh, N.Ireland BT93 3FY Tel: 028 6865 9300 or 028 6865 8501 Intl: +44 28 6865 9300 or +44 28 6865 9300 or +44 28 6865 8501 takethetour@belleek.ie www.belleekpottery.ie

Location

Belleek

From Enniskillen follow A46 to Belleek. From Dublin, take the N3 to Enniskillen. From Belfast, take M1 to Ballygawley and A4 to Enniskillen

SatNav: Latitude/Longitude 54.4790, -8.0932

Opening Times

Open All year round Mon to Fri 09:00–17:30h and weekends from March to Dec

Tours: Mon to Fri Year round Sat Jun to Sept. No tours on Sun Details on web Open Good Friday and Easter Monday (no tours on these days)

Admission Rates Adult £6, Senior/Student £4 Child (U12) Free

Information Restaurant, Shopping, Museum, Multilingual AV & Visitor Guides

Parking Car and coach parking available



Map of attractions / entertainments, see pages 4 and 5

Castle Archdale Country Park

Enniskillen, Co. Fermanagh

Country Park on the Shores of Lower Lough Erne



Visitors can enjoy walks in the park that will take you past the lough shore, the deer park enclosure, wildfowl ponds, wildflower meadow and butterfly garden.

Throughout the park evidence of the 1939-45 War can be found. During the war Lough Erne played an important role as the most westerly flyingboat station. Today visitors can explore ammunition dumps, flying-boat docks, slit trenches etc. Families may also enjoy a cycle trail waymarked around the park.

A must see for all visitors is the Archdale Centre, which contains various exhibitions including 'Castle Archdale at War'. The exhibition highlights Castle Archdale's important role in WW2 as the most westerly flying-boat station, from which aircraft protected the allied convoys from the U-boat threat in the North Atlantic.

Visiting

Contact

Castle Archdale Country Park Rossmore Lisnarick, Enniskillen Co. Fermanagh BT94 IPP Tel: 028 6862 1588 Intt: +44 28 6862 1588

10 10

Location

niskillen

Located off B82 Enniskillen to Kesh Road, 10 miles from Enniskillen, 5 miles from both Kesh & Irvinestown

SatNav: Latitude/Longitude 54.4777, -7.7283

Opening Times Country Park open year round Facilities available 10:00–17:00h

Admission Rates Free

Information Tea Rooms & Shop (seasonal opening) Parkina

Car & coach parking (in Courtyard)

Lough Erne

Enniskillen, Co. Fermanagh

Upper and Lower Lough Erne are widened sections of the River Erne with the town of Enniskillen situated on the short stretch of the river between the lakes. An area popular



for angling and watersports with waterskiing, rowing, canoeing, sailing and wakeboarding being amongst the most popular. Castles, museums, monastic settlements and round towers are located on the many islands in the area. Spend a few hours or even moor up for an overnight adventure on some of the islands. Popular for cruising holidays, this is a hub for boating enthusiasts.

Visiting

Contact Lough Erne Enniskillen Co. Fermanagh

Location Enniskillen is about 2 hours drive from Belfast and 2 & 1/2 hours from Dublin

Information

Lough Erne is approximately 40 miles (64km) long and has an average width of 5 miles (8km)

Further information available at www.fermanaghlakelands.com

Enniskillen Castle and Heritage Town eritageisland

The set of

Enniskillen, Co. Fermanagh 1125

Enniskillen, Ireland's only island town, is the county town of Fermanagh. Enniskillen Castle, which was built 600 years ago by the Gaelic Maguires, was strategically important throughout its history, and now houses Fermanagh Visitor Information Centre, Fermanagh County Museum and the Inniskillings Museum. The site re-launched in August 2016. 7 new galleries interpret Fermanagh's rich heritage and a genealogy service is available 3 afternoons/week. Café and Shop on-site



Contact

Enniskillen Castle and Heritage Town Enniskillen, Co. Fermanagh, BT74 7HL Tel: 028 6632 5000 Intl: +44 28 6632 5000 castle@fermanaahomaah.com www.enniskillencastle.co.uk

SatNav: Latitude/Longitude 54.3461, -7.6444

Opening Times

Year Round: Mon to Fri & B/H NI & ROI 09:30*–17:00h. Sat 11:00–17:00h Jun to Sept, Sun 11:00–17:00h *09:30h Visitor Centre open 10:00h for museum galleries

Admission Rates Adult £5, Child £3.50, Child U5 Free Senior/Student £3.50 Family (2+2) £13.50

Parking Free parking available

The Buttermarket Craft & Design Courtyard

Enniskillen, Co. Fermanagh



Craft & Design Centre

Housed in the restored early 19th century dairy market, Buttermarket Craft & Design Courtyard comprises of seventeen art and craft units, a coffee shop and a gift shop. The buildings have been tastefully renovated and add to the shopping experience.

Buttermarket is the central focus for the thriving craft industry in Fermanagh as it is situated in the heart of Enniskillen.

A number of crafts such as pottery, fly-tying, ceramics,

handmade jewellery, textiles, picture framing and original art can be found in the beautifully renovated buildings.

Visitors can enjoy the relaxed atmosphere of the Buttermarket, while being surrounded by a feast of contemporary and inspirational gifts from the shops, studios and galleries of some of Ireland's top crafts people and artists. While at the centre enjoy tasty and delicious homemade fayre from Rebecca's Coffee Shop.

Contact

The Buttermarket Craft & Design Courtyard, Down Street, Enniskillen Co. Fermanagh, BT74 7DU Tel: 028 6632 3117 Intl: +44 28 6632 3117

Location

nniskillen

The Buttermarket Craft & Design Courtyard is located in the heart of Enniskillen. The town is located almost exactly in the Centre of the County on the natural island which separates the Upper and Lower sections of Lough Erne

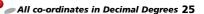
SatNav: Latitude/Longitude 54.3463, -7.6381

Opening Times Open 10:00–17:30h, Monday to Saturday all year round

Admission Rates Free

Information Rebecca's Coffee Shop & Boston Quay treasure house

Parking Free Parking Adventure COM



Drumlane Abbey & Round Tower

Milltown, Co. Cavan

An ancient monastic site



Overlooking Garfinny Lough, the Abbey, Church and Round Tower believed to have been founded by St. Colmcille, date back to 555 AD. Originally wooden buildings, these were replaced by stone in the 12th Century, and later added to in the 15th Century. Different types of stone were used in each century, which can clearly be seen when viewing the Round Tower. Towers were erected between the 5th and 13th centuries and are of Christian and ecclesiastical origin. They served as belfries and security for secret utensils, books, relics and

other valuables in case of sudden attack. The entrance to the tower is about 9 feet from the ground. Breath-taking views over the lake, along with the peaceful countryside, make this site a wonderful natural retreat.



Contact Drumlane Abbey & Round Tower Milltown Co. Cavan info@thisiscavan.ie www.thisiscavan.ie

Location Located just outside the village of Milltown

SatNav: Latitude/Longitude 54.0583, -7.4790

Parking Parking available on-site

The Cathedral of Saint Patrick and Saint Felim

Farnham Street, Cavan

An historic and spectacular Cathedral

Also known as Cavan Cathedral, this Roman Catholic cathedral is located in Cavan town. With its 68m spire and flanking domes, this is one of the most impressive and eye-catching buildings in the town. Completed in 1942 the vast interior is shaped like a basilica and extensive use is made of different colours of marble. The cathedral houses many fine examples of ecclesiastical art and is neoclassical in style with a single spire. The portico consists of a tympanum supported by four massive columns of Portland stone with Corinthian caps. The tympanum figures of Christ, St Patrick and St Felim were created by the Dublin sculptor, Edward Smith. The twenty



eight columns in the Cathedral, the pulpit on the south side and all the statues are of Pavinazetto marble and came from the firm of Dinelli Figli of Pietrasanta in Italy.

Visiting

Contact

Cavan

The Cathedral of Saint Patrick and Saint Felim Farnham Street Cavan Co. Cavan, H12 X977 049-433 1496 pastoralcentre@kilmorediosese.ie www.kilmoredpc.ie

Location Located in Cavan town

SatNav: Latitude/Longitude 53.9951, -7.3617

Information Mass times Sun: 10:00 & 11:30h Sat: 19:30h

Parking Pay & display street parking, car parks also available

Rossmore Forest Park

The set of

Monaghan Town, Co. Monaghan

The park covers over 320 hectares with many forest and lakeside walks, a wonderful play park for children, a giant sculpture trail and remnants of its past life as an estate. The walks range in length from two to four miles



and are well posted. The most scenic walk, only 3 miles long, is the Priestfield, with a colonnade of yews and leads past the Rossmore family crypt. Fine specimens of oak, ash, spruce, beech, larch and giant redwood are on show, with extensive plantings of rhododendron in full bloom early summer.

Visiting

Contact

Rossmore Forest Park Monaghan Town Co. Monaghan Tel: 047–81122 (Tourist Office) Jun to Sept www.coillte.ie

SatNav: Latitude/Longitude 54.2329, -6.9993

Information

Public toilets, picnic tables, walking trails

Part of the forest has a cycle friendly trail as part of a long distance route Open from 8am (daylight hours) Free Admission

Parking

On-site car parking

Clones Heritage Town

Clones, Co. Monaghan

Home to Clones lace, this heritage town is an old Monastic settlement dating from the 6th century with interesting, easily accessible, historic sites all located within the town centre. Journey back in time with local guides on a Walking Tour of the town. Unique attractions include the Clones Lace Museum in the Ulster Canal Stores and the Cassandra Hand Folk & Famine Centre.



eritageisland

eritageisland

Contact Clones Heritage Town Clones Co. Monaghan, H23 DN76 Tel: 047-52125 Intl: +353 47 52125 ulstercanalstores@outlook.com www.monaghantourism.com

SatNav: Latitude/Longitude 53.9779, -6.7188

Opening Times Ulster Canal Stores: Tues–Sat 09:00– 18:00h Cassandra Hand Folk & Famine Centre: May to Sep, Mon–Fri 10:00–16:00h Oct to Apr, by Appointment

Admission Rates Free admission

Parking Free parking available throughout Clones

Carrickmacross Heritage Town

Carrickmacross, Co. Monaghan



A bustling market town with a range of heritage sites to be explored, offering you a glimpse into the past. Visit the Carrickmacross Workhouse for an evocative experience of times past; browse through the wonderful Collective at Market Square; hear the story of the famous Carrickmacross Lace or take a guided walking tour.

Map of attractions / entertainments, see pages 4 and 5

Visiting

Contact

Carrickmacross Heritage Town Carrickmacross Co. Monaghan, H18 YT50 Tel: 042-966 4176 Intl: +353 42 966 4176 info@carrickmacrossworkhouse.com www.monaghantourism.com

SatNav: Latitude/Longitude 53.9779, -6.7188

Opening Times Lace Gallery and Collective at Market Square: Open Mon–Sat Workhouse : Open Mon–Fri Guided Walking Tours: 11:00h Saturdays Apr to Oct

Admission Rates See website for further details

Parking Free parking available at Carrickmacross Workhouse



Ulster American Folk Park

Omagh, Co. Tyrone

Immerse yourself in the story of Irish emigration at the museum that brings it to life. Experience the adventure that takes you from the thatched cottages of Ulster, on board a full-scale emigrant sailing ship, to the log cabins of the American Frontier. Meet an array of costumed characters along the way with traditional crafts to show, tales to tell and food to share. Museum Highlights: A Step in Time: the Story of Irish Dance at home and away.



eritage**island**

Ulster American Folk Park 2 Mellon Road, Castletown Omagh, Co. Tyrone, BT78 5QU Tei: 028 8224 3292 Intl: +44 28 8224 3292 info@nmni.com www.nmi.com

SatNav: Latitude/Longitude 54.6588, -7.3354

Opening Times Mar to Jun & Sep: Tue to Sun 10:00–17:00h Jul & Aug: Mon to Sun 10:00–17:00h Oct to Feb: Tue to Fri 10:00–16:00h Sat & Sun 11:00–16:00h Closed Mondays except Bank Holidays

Admission Rates Adult £9, Child £5.50 Child (U5) Free Concession £7, Family (2+3) £25

Parking Coach & Car parking available

An Creagán

Creggan, Co. Tyrone

Explore. Shop. Play



An Creagán is located between the historic town of Omagh and the market town of Cookstown at the foothills of the majestic Sperrin Mountains. The site offers a range of facilities and activities for families, couples, individuals and groups.

Amongst this area of stunning natural beauty visitors will find stunning landscapes, wonderful wildlife, exciting outdoor activities and family fun.

There are many walks and cycle trails on the grounds or enjoy

a picnic by the community garden and duck pond.

Visit the interpretative exhibition on site before going on a journey of exploration of the wider region. The exhibition interprets the prehistoric monuments, natural environment, heritage and culture of the Creggan region. The exhibition is presented with wall mounted illustrations and information, selection of artefacts, short films and touch screen information.

Visiting

Contact

An Creagán, Creggan Omagh, Co Tyrone, BT79 9AF Tel: 028 8076 1112 Intl: +44 28 8076 1112 info@ancreagan.com www.an-creagan.com

Location

Creggan

Located on the A505, mid way between the historic town of Omagh and the market town of Cookstown at the foothills of the majestic Sperrin Mountains

SatNav: Latitude/Longitude 54.6633, -7.0358

 Opening Times

 Café open daily 10:00–15:00h

 Restaurant open:

 Fri & Sat 10:00–21:00h

 Sunday 10:00–15:00h & 17:00–

 20:00h

Visitor Centre & Exhibition open daily 11:00–17:00h

Admission Rates Free

Information Exhibitions Licensed Restaurant Craft & Gift Shop

Parking Parking available. Centre opening hours apply

Armagh

Armagh City

The First Place

A majestic landscape, rich in cultural heritage and mythical legends. Set amidst the splendour of rolling drumlins, parks, open spaces & legendary orchards. Visit Armagh's places and people. Immerse yourself in their world.

There are many special things to experience in Armagh, ranging from the historically unique Navan Fort, two Saint Patrick's Cathedrals, Ireland's only Planetarium, Irish Fusiliers Museum, Armagh County Museum, No 5 Vicars' Hill, the Cardinal O'Fiaich Memorial Library and Archive, the Milford House Collection, Armagh Public Library, unmatched Georgian architecture, the amazing green space of the Mall and the chance to indulge in all manner of activities in a beautiful natural environment

Heritageisland

1 Design

Key events in Armagh include Saint Patrick's Festival (March), Food & Cider Festival (September), and Georgian Festival (November).



Visiting

Contact

rmagh

Armagh Visitor Information Centre 40 English Street, Armagh BT61 7BA Tel: 028 3752 1800 Intl: +44 28 3752 1800 info@visitarmagh.com www.visitarmagh.com

40 miles from Belfast, 85 miles from

SatNav: Latitude/Longitude 54.3493, -6.6545

Opening Times

Attractions throughout the city centre have various opening times For information about attractions and events go to www.visitarmagh.com

Information

Armagh is family-friendly. Leisure facilities include swimming pool, planetarium and theatre with wide range of kids arts, crafts and drama. Play park in the Palace Demesne has walks, an orienteering trail and sensory garden

Parking

Free and paid for car parking in the City. Coach parking at various attractions. Drop off points in city



Armagh County Museum

Armagh City

The Oldest County Museum in Ireland



The collections at Armagh County Museum capture centuries of stories relating to the people who lived, worked and had connections with this famous city and historic county. With collections ranging from local history and fine art, to archaeology and natural history, this is the ideal place to experience a flavour of the famous 'Orchard County'. Some of the most intriguing stories of local lives are interwoven amid the diverse displays. From splendid wedding

dresses and rural crafts to fine military uniforms, each object conveys its own human story.

Working with the local community the museum provides a venue for a wide variety of exhibitions. The Museum is an ideal place to begin and explore the fair county of Armagh.

Visiting

Contact

Armagh County Museum The Mall East, Armagh, BT61 9BE Tel: 028 3752 3070 Intl: +44 28 3752 3070 www.armagh.co.uk/ armagh.countymuseum/

Location

Armagh

On entering Armagh City the museum is located along The Mall East, between the old gaol and the courthouse

SatNav: Latitude/Longitude 54.3493, -6.6494

Opening Times

Open year round: Mon to Sat 10:00–17:00h, Sat 10:00–13:00h and 14:00–17:00h. Closed Sundays Contact the museum for Christmas & New Year opening times

Admission Rates Free

Information

Wheelchair access, with a ramp and lift to the first floor

Parking

A disabled parking space is available opposite the Museum. Paid parking is also available close-by



Saint Patrick's Cathedral Armagh

Armagh City

Armagh's Anglican Cathedral

Saint Patrick's Church of Ireland Cathedral stands on the hill from which the City of Armagh derives its name—Ard Macha; the hill of Macha. Less than half a mile away on the adjoining hill is Saint Patrick's



Roman Catholic Cathedral.

Both Cathedrals are part of the Northern Ireland Tourist Board's Saint Patrick's Trail.

Visitors to the cathedral are welcome to join any of the Sunday or daily services, or just spend time either in quiet reflection or looking at the beautiful architecture.

Guided tours are available, please contact the Cathedral for further details.

/isiting

Contact

Saint Patrick's Cathedral Armagh Cathedral Close, Armagh, BT61 7EE Tel: 028 3752 3142 Intl: +44 28 3752 3142 www.stoatricks-cathedral.ora

it will

Location

The Cathedral is located in Armagh City, the geographical heartland of Northern Ireland, a beautiful rural historic area served by the main motorway network in Northern Ireland

SatNav: Latitude/Longitude 54.3477, -6.6562

Opening Times

April to October 09:00–17:00h November to March 09:00–16:00h Group tours must be pre-arranged with the Cathedral Steward

Admission Rates Adult £3 Children Free



Navan Centre & Fort– Emain Macha

Armagh City

From where the ancient Kings of Ulster ruled...

Where myth and reality meet—the ancient seat of Kings and the earliest capital of Ulster. Immerse yourself in life 2,000 years with a visit to the Iron Age dwelling (Apr to Sept), where you will be welcomed into the clan with a cleansing ceremony & traditional purification involving smoke and fire!

Taste traditional homemade herb bread & mead and enjoy storytelling by the fire, including the tales of Ulster's greatest heroes and warriors. With archaeological evidence dating back to 95BC, experienced tour guides will accompany



you to what is undoubtedly one of Ireland's most famous sites, Emain Macha (Navan Fort). For children, the indoor and outdoor Archaeology Discovery space is a must-see, along with the Ecology trail to truly appreciate the diversity of wildlife in the area.

Visiting

Contact

Navan Centre & Fort - Emain Macha 81 Kilylea Road, Armagh, BT60 4LD Tel: 028 3752 9644 Intt: +44 28 3752 9644 navan@armaghbanbridgecraigavon. gov.uk

www.visitarmagh.com/navan

Location 1.5 miles from Armagh on the Killylea Road

SatNav: Latitude/Longitude 54.3444, -6.7016

Opening Times

Open year round Apr 01 to Sep 30: 10:00–17:30h (Last admission 16:00h) Oct 01 to Mar 31: 10:00–16:00h (Last admission 15:00h)

Admission Rates

Please check website or telephone for details

Information

Coffee shop, picnic area & gift shop Exhibition area. Various children's activities throughout

Parking Coach & Car parking available

Discover Boyne Valley

The set of

County Meath and County Louth

eritageisland

Birthplace of Ireland's Ancient East

Journey through time in the Boyne Valley. 5,000 years ago the first farmers in Ireland built the famous tombs at Newgrange and Knowth (accessible via the newly refurbished Brú na Bóinne visitor centre). Early Christian high crosses and round towers may be seen at Kells

and Monasterboice while the largest Anglo-Norman castle in Ireland is situated in Trim. Oldbridge House offers a visitor centre for the monumental Battle of the Boyne which took place in 1690. Heritage and cuisine combine in Navan and Slane with gourmet restaurants



and artisan food producers; while nearby Drogheda boasts a buzzing arts scene as well as museums and galleries. The Boyne Valley is also the home of the ancient Samhain tradition, now showcased with the annual Spirits of Meath and Púca Halloween festivals.

Visiting

Contact

Boyne Valley Tourism Buvinda House Dublin Road, Navan Co. Meath, C15 Y291 info@discoverboynevalley.ie www.discoverboynevalley.ie

Location

Situated in the East of Ireland only 30 minutes from Dublin



So much to see and do, from historic sites to family adventures. Excellent accommodation and food options. Download the Discover Boyne Valley App or call into one of the tourist information offices. See discoverbovnevallevie for details



Old Mellifont Abbey

Drogheda, Co. Louth

The first Cistercian Monastery in Ireland



Mellifont Abbey, located close to the town of Drogheda in Co. Louth is the first Cistercian monastery in Ireland founded in 1142 by St Malachy of Armagh. The abbey sits on the banks of the River Mattock, approx 10 km north-west of Drogheda. Little of the original Abbey now remains, although visitors can see one of its most unusual features; an octagonal lavabo c.1200. This lavabo was used by the monks to wash their hands before eating. The Visitor

Centre houses an interesting exhibition on the work of masons in the Middle Ages with fine examples of their craft on display. Access to site by stone stairway.

Visiting

Drogheda

Contact Old Mellifont Abbey Tullyallen, Drogheda Co. Louth, A92 K682 Tel: 041-982 6459 mellifontabbey@opw.ie

www.heritageireland.ie Location 10km north-west of Drogheda off the R168 (Drogheda-Collon Road)

SatNav: Latitude/Longitude 53.7428, -6.4586

Opening Times May 30 to Sept 04 Daily 10:00–18:00h Last admission 45 mins before closing

Admission Rates Adult €5, Senior/Group €4 Child/Student €3, Family €13

Information

Guided tours available on request Picnic area. Leaflet/Guide books available in English, Irish, French, German, Italian, Spanish To contact outside of opening hrs please call 041-988 0300

Parking Public car & coach parking



Carlingford Lough Ferry

Greencastle, Co. Down

An unforgettable voyage of discovery

Whether you're taking a day trip or enjoying a holiday break, the new Carlingford Lough Ferry is an unforgettable experience and a great adventure for the family. Located midway between Belfast and Dublin, Carlingford Lough Ferry connects the majestic Mountains of Mourne in Northern Ireland with the dramatic Cooley Peninsula at the beginning of Ireland's Ancient East in the Republic of Ireland. Surrounded by epic scenery and shrouded in mystery, with a rich tapestry of legend and folklore hidden in its hills. This largely undiscovered region is an area of outstanding natural beauty which can be enjoyed from the upper viewing deck of the car ferry. Enjoy the medieval town of Carlingford with its wonderful range of craft and curiosity shops, exquisite boutiques and delicious cuisine or for the more active, enjoy camping, cycling and mountain bike trails. Explore a much greater playground with

outdoor adventure, beaches, golf, nature, heritage and stunning scenery.

The Carlingford Lough Ferry connects a range of fantastic holiday activities on both sides of the Lough. Relax on Port Beach located a few short miles north of the fishing village of Clogherhead in Co. Louth or embrace the high-octane energy at the Funtasia Water Park in Drogheda and Tayto Theme Park in Co. Meath. Carlingford Lough ferry is your route to enjoy the best experiences during your vacation in Ireland.

To plan your trip visit www.carlingfordferry.com and enjoy a 10% online booking discount.



Visiting

Contact

Carlingford Lough Ferry Greencastle Co. Down BT34 4LR info@carlingfordferry.com www.carlingfordferry.com

Location

Greencastle

From Belfast/Kilkeel, follow signs for Greencastle/Greencastle Castle, approx 4.8 miles south from Kilkeel town Approx. 55 miles from Belfast City

SatNav: Latitude/Longitude 54.0386, -6.0957

Sailing Times

Every hour on the hour from Greencastle. Every hour on the half hour from Greenore Sailing times are subject to change See website for timetable ξ live sailing status

Fares

Car Single: £13.50/€15 Car Return: £22.50/€25 For other ticket types please check www.carlingfordferry.com and avail of a 10% discount

Information Toilets available in both terminal

car parks

Parking

Car parking spaces are available for foot passengers



Mourne Mountains

Co. Down

"Where the Mountains of Mourne sweep down to the sea"



The Mourne Mountains are the highest and most dramatic mountain range in Northern Ireland, its summits crowned by granite tors. The mountains are criss-crossed by a network of paths and tracks and walking route cards are available from the visitor information centre in Newcastle. The routes providie enthusiastic walkers with incredible opportunities for exploration across the distinctive summits of 12 mountains spanning 15 miles in length. The Mournes are divided into 2 distinctive areas —the Eastern or 'High' Mournes and the Western or 'Low' Mournes.

Any newcomer to the Mournes will be amazed at the variety of landscapes that can be encountered within such a confined geographical area.

Percy French's song, 'Where the Mountains of Mourne sweep down to the sea' make them the best known mountains in Ireland.

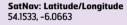
Visiting

Contact

Mourne Mountains Co. Down www.visitmournemountains.co.uk

Location

The Mourne Mountains are in County Down, lying 31 miles (50km) south of Belfast and just over 62 miles (100km) north of Dublin



Information

Further information available Newcastle Visitor Information Centre 10-14 Central Promenade, BT33 0AA 028 4372 2222 +44 28 4372 2222 newcastle.vic@nmandd.org www.discovernorthernireland.com



Tyrella Beach

Downpatrick, Co. Down

Stunning Blue Flag Beach



Tyrella beach can be found within Dundrum Bay, Downpatrick, County Down. It is an award-winning beach stretching for two kilometres and backed by 25 hectares of mature dunes.

Visitors can enjoy beautiful scenic walks and enjoy the habitat of local flora and fauna.

Facilities on the beach include:

safe bathing, dog free area, walks and tourist information. The clean waters invite water sport

enthusiasts

and the beach

provides a safe haven for families and groups who wish to picnic in a clean environment.

The Beach is owned and managed by Down District Council.

Lifeguards patrol the beach daily during July and August.

Visiting

Contact

Tyrella Beach, Clanmaghery Road Downpatrick, Co. Down, BT30 8SU Tel: 028 4461 0800 Intl: +44 28 4461 0800 www.downdc.gov.uk

Location

wnpatrick

Tyrella Beach is situated on the A2 Killough to Clough Rd 7 miles from Downpatrick and 12 miles from Newcastle

SatNav: Latitude/Longitude 54.2536, -5.7469

Information

Facilities include wheelchair access and toilets on site. Special disabled parking on the beach can be arranged

Parking

Adventure

Car park charges during summer season, special disabled parking on the beach can be arranged on request

Map of attractions / entertainments, see pages 4 and 5



Dundrum, Co. Down



An extraordinarily beautiful dune landscape

On the coast of County Down lies the Murlough National Nature Reserve. The reserve offers a spectacular view of Slieve Donard, the highest peak in the Mourne Mountains and Dundrum Bay

Since 1967 Murlough has been Ireland's first Nature Reserve. owned by the National Trust.

The 6,000 year old sand dune system provides an excellent area for walking and bird watching due to its spectacular location at the edge of Dundrum Bay and the Mourne Mountains.

Visitors will come across a network of paths and boardwalks through the dunes, woodland and heath. Along here they can enjoy an array of butterflies and wild flowers.

Family & children

The main car park has a number of BBQ friendly picnic tables and a safe area for a football kick around. Feel free to spread a blanket on the beach too, but please take your litter home. Family fun events held over the summer. Children's nature trail quiz and activity packs.

These walks will provide you with access to one of the finest beaches in Co. Down.

From the magnificent beach, sea watchers can observe more sea birds and in the summer and autumn both common and grey seals. The rich wildlife of this area changes with the seasons but there is always something of interest.



Free

Parking

The car park is open all year round with admission charged when facilities such as the Beach Café are onen





Murlough National Nature Reserve Keel Point, Dundrum Co. Down, BT33 ONQ Tel: 028 4375 1467 Intl: +44 28 4375 1467 murlough@ngtionaltrust.org.uk www.nationaltrust.org.uk/murlough

ste de

Location

Dundrum •

Murlough lies just off the A2, the main Belfast to Newcastle road near Dundrum village. Look out for the sians

SatNav: Latitude/Longitude 54.2243, -5.8761

Opening Times

Access all year Facilities open weekends £ Bank/Public Holidays Facilities open all week Easter and June to October

Admission Rates

Information Beach Café

It is always recommended to check Admission Rates and Opening Times before travelling

Exploris Aquarium

Portaferry, Co. Down

Northern Ireland's only aquarium



A sunken galleon, friendly sharks, super cute seals and an Asian otter family all showcase in Northern Ireland's only aquarium.

Located in Portaferry on the shores of Strangford Lough, your journey will begin with a focus on the lough and Irish Sea where you will get a 'hands on' experience as you tickle the belly of a small shark and feel the spikes on a sea urchin.

Continue to the colourful coral reefs of the Tropical Ocean and see if you can find 'Nemo' and 'Dory' before entering the

smugglers cove where sharks circle above you. Return to the shores to see the endangered but playful otters and witness conservation in action in the nursery seal pens and outdoor pools. Don't forget to explore the dark depths of the Reptile filled Rainforest where a snappy crocodile and green geckos hide.

Visiting

Contact

Exploris Aquarium The Rope Walk, Castle Street Portoferry, Co. Down BT22 INZ Tel: 028 4272 8060 Intl: +44 28 4272 8060 info@explorisni.com www.explorisni.com

Portaferry Location

From Belfast take the A20 through Newtownards and on to Portaferry

SatNav: Latitude/Longitude 54.3817, -5.5494

Opening Times

Open 7 days a week, 10:00–17:00h (last admission 16:00h)


Admission Rates Adult £10.50, Child £9, Senior/ Student £8.50, Family (2+2) £31.50 Book online for discount!

Information

Multi-tiered soft play zone from 0–8 yrs. Café and restaurant overlooking the seal sanctuary. Gift shop on-site

Parking

Public carpark adjacent to Exploris offers limited free parking



Hillsborough Castle & Gardens

Hillsborough, Co. Down

Enjoy a majestic day out at Northern Ireland's Royal Residence. Hillsborough Castle showcases beautiful State Rooms and gives an intimate glimpse behind the scenes into the personal living quarters of a working royal household. 100 acres of wonder await in the castle's gardens to delight the senses. The gardens are bursting with colour and features including a Walled Garden and enchanting pinetum. eritageisland



Visiting

Contact

Hillsborough Castle & Gardens The Square, Hillsborough Co. Down, BT26 6AG Tel: 033-3320 6000 Intl: +44 33 3320 6000 hillsboroughcastle@hrp.org.uk www.hrp.org.uk/hillsborough-castle

SatNav: Latitude/Longitude 54.4630, -6.0891

Opening Times Opening times and days may vary Check website for further details

Admission Rates See website

Parking Free on-site parking. Main car park accessible from A1

Belshaw's Quarry Sculpture Park

Lisburn, Co. Down

Comprising of 8 stunning and thought-provoking sculptures, the reserve has recently been designated as an Area of Special Scientific Interest due to the uniquely accessible series of geological features.







eritageisland

Mount Stewart

Newtownards, Co. Down

Voted one of the world's top ten gardens, reflecting a rich tapestry of design and planting artistry bearing the hallmark of its creator. Edith, Lady Londonderry's passion for bold planting schemes, coupled with the mild climate of Strangford Lough, means rare and tender plants from across the globe thrive in this celebrated garden. Explore the exquisite house, a world-class collection of paintings and many other internationally significant items.



Heritage Island

Visiting

Contact Mount Stewart

Newtownards, Co. Down, BT22 2AD Tel: 028 4278 8387 Intt: +44 28 4278 8387 mountstewart@nationaltrust.org.uk www.nationaltrust.org.uk

SatNav: Latitude/Longitude 54.5516, -5.6021

Opening Times Open year round Check website for details

Admission Rates Adult £11.50, Child £5.75 Family £28.75 (Rates include voluntary Gift Aid) Parking

Coach & Car parking available

Ulster Transport Museum

Holywood, Co. Down

Ulster Transport Museum tells the story of transport and social change in Ulster since the start of the modern era. It is a well of inspiration for the designers, engineers and adventurers of the future, creatively displaying one of Europe's largest and most comprehensive transport collections. Come and experience this incredible story for yourself.



/isiting

Contact Ulster Transport Museum 153 Bangor Road, Cultra Holywood, Co. Down, BTI8 OEU Tel: 028 9042 8428 Inti: +44 28 9042 8428 info@nmni.com www.nmni.com

SatNav: Latitude/Longitude 54.6491, -5.7989

Opening Times Mar to Sept, Tue to Sun 10:00–17:00h Oct to Feb, Tue to Fri 10:00–16:00h Sat to Sun 11:00–16:00h Closed Mon except B/Holidays

Admission Rates Rates for park and museum Adult £9, Child £5.50 Child (U5) Free Concession £7 Family (2+3) £25

Parking Coach & Car parking available

Ulster Folk Museum

Holywood, Co. Down

Ulster Folk Museum has rolling countryside and a bustling town filled with authentic period buildings. Step back in time and experience what life was like in rural Ulster over 100 years ago. Explore thatched cottages, farms, schools and shops. Chat to costumed visitor guides as they demonstrate traditional crafts and offer you freshly-baked treats in the Folk Museum. **Heritageisland**



Contact Ulster Folk Museum 153 Bangor Road, Cultra Holywood, Co. Down, BT18 OEU Tel: 028 9042 8428 Intl: +44 28 9042 8428 info@nmi.com

SatNav: Latitude/Longitude 54.6491, -5.7989

www.nmni.com

Opening Times Mar to Sept, Tue to Sun 10:00–17:00h Oct to Feb, Tue to Fri 10:00–16:00h Sat to Sun 11:00–16:00h Closed Mon except B/Holidays

Admission Rates Rates for park and museum Adult £9, Child £5.50 Child (U5) Free Concession £7 Family (2+3) £25

Parking Coach & Car parking available

It is always recommended to check Admission Rates and Opening Times before travelling

Pickie Funpark

Bangor, Co. Down 114-11-

Great family fun

Pickie Funpark is one of Northern Ireland's most popular visitor attractions providing a fun day out for all. Children can play in the adventure playground, enjoy the watery fun of the splash pads, enjoy a ride on the

disco ducks or climb aboard the Pickie Puffer for a narrowgauge railway journey around the colourful landscape. All the family can pedal a giant Swan around the shallow waters of the lovely Lagoon, compete with each other on the mini golf course or take a break in the café.



I DE REAL

The park also features brightly coloured Victorian-style beach huts offering comfortable changing facilities whilst capturing the spirit of times past.

The fresh, modern café has a fantastic family friendly menu and boasts superb views over Bangor Marina and Belfast Lough.

Pickie Funpark Marine Gardens, Bangor Co. Down, BT20 5AG Tel: 028 9145 0746 Intl: +44 28 9145 0746 hello@pickiefunpark.com www.pickiefunpark.com

Location

Pangor

From Bangor town centre follow the B20 to Princetown Road and continue to Marine Gardens

SatNav: Latitude/Longitude 54.6647, -5.6747

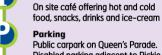
Opening Times

Open Daily Year Round Apr, May & Sept 09:00–19:00h Jun to Aug 09:00–21:00h Oct to Mar 09:00-16:00h


Admission Rates

Free Admission but the individual attraction prices vary. See website for further details

Information



Parking Public carpark on Queen's Parade. Disabled parking adjacent to Pickie












Museums Historic Houses Gardens Distilleries Heritage Towns Caves Interpretative Centres Family Days Out Castles Suggested Tour Itineraries



of discounts at Ireland's leading visitor attractions.

Guides & Discount Pass, On-line Tickets & Events details available at www.heritageisland.com





Visitor Attractions Guides



Discount Pass



A–Z Index

Ref Attraction	See page
2 17th Century Walls	18
4 An Creagán	28
Andrew Jackson Cottage	
& US Rangers Centre	13
0 Antrim Castle Gardens	12
4 Armagh	29
43 Armagh County Museum	29
3 Belfast City Hall	8
4 Belfast City Sightseeing	9
30 Belleek Pottery	23
Blue Flag Beaches Donegal	22
Blue Flag Beaches	13
34 The Buttermarket Craft	
& Design Courtyard	25
48 Carlingford Lough Ferry	32
B Carnfunnock Country Park	14
Oarrickmacross Heritage Town	27
Or Castle Archdale Country Park	24
30 The Cathedral of Saint Patrick and Saint Felim	26
1 Causeway Coastal Route	15
38 Clones Heritage Town	27
Crumlin Road Gaol	
40 Discover Boyne Valley	31
2 Donegal Castle	20
3 Drumlane Abbey & Round Tower	26
3 Enniskillen Castle and Heritage Town	
Exploris Aquarium	35
 Banad Lighthouse 	19
Flame Gasworks	17
 Giant's Causeway Visitor Experience 	16
Glants Causeway Visitor Experience Gilbe House & Gallery	20
-	14
B Glenoe Waterfall	14

	see paye
4 Glenveagh National Park	19
10 Gracehill Village	15
8 The Great Light & Titanic Walkway	11
Hillsborough Castle & Gardens	35
2 HMS Caroline	8
😳 Lough Erne	24
20 Lough Foyle Ferry	17
🚺 Mid & East Antrim	14
5 Mount Stewart	36
49 Mourne Mountains	33
Murlough National Nature Reserve	34
45 Navan Centre & Fort-Emain Macha	30
2 Ness Country Park	18
20 Newmills Corn & Flax Mills	20
Old Mellifont Abbey	31
50 Pickie Funpark	37
Rathlin West Light Seabird Centre	16
37 Rossmore Forest Park	27
4 Saint Patrick's Cathedral Armagh	30
28 Slieve League Cliffs	21
6 St. Anne's Cathedral	10
🕖 St. George's Market	10
1 Titanic Belfast	7
50 Tyrella Beach	33
40 Ulster American Folk Park	28
50 Ulster Folk Museum	36
Olister Museum	12
55 Ulster Transport Museum	36
29 Waterworld & Bundoran Seaweed B	aths 22
Ireland's North	
Map of Attractions	4/5



luthentic C

SHOP

ONLINE

CLICK & COLLECT

lewellers

25 MAINGUARD ST. GALWAY © 091 562 310 2 GRAFTON ST. DUBLIN 2 © 01 607 4018 FB.COM/CLADDAGHJEWELLERS SHOP@THECLADDAGH.COM

www.TheCladdagh.Com

LEGEND ^{of} che Claddagh Ring

VISITOR CENTRE GALWAY

GALWAY'S NEW AND EXCITING CLADDAGH RING VISITOR CENTRE AND WORKSHOP

Learn about the origins of Galway's iconic Claddagh ring which dates back over 300 years. Come and see where the Authentic Claddagh Ring[™] is made.

> 26 Shop Street, Galway. ⊕ www.CladdaghLegend.com ♂ fb.com/claddaghlegend