

YourDailyAdventure.com

an Amazing Holiday Break at a




Take our 2-minute online feedback survey, and you could win this fantastic prize.

This Daily Adventure guide provides you with lots of great ideas on things to do, see and enjoy during your Ireland holiday. We encourage and welcome reader feedback and, therefore, if you take our 2-minute **online survey** you will have a chance of winning a wonderful Lighthouse Holiday Break for up to 5 people sharing at a choice of locations around Ireland.

Take the Survey and Win

Our feedback survey will take you no more than 2 minutes to complete, and you can do so online via www.YourDailyAdventure.com/enter, OR you can scan the QR code above.

You must complete the online survey no later than Friday, October 9, 2020.



The Prize

A Stay at an Amazing Irish Lighthouse

Great Lighthouses of Ireland features 14 amazing lighthouses perched high in dramatic locations around Ireland's stunning coastline. They are wonderful to visit, and visitors can also stay at eight of these lighthouses.


See www.GreatLighthouses.com.

The lucky winner, selected from those completing our survey, will get to enjoy an exhilarating 3-night stay, for up to 5 people sharing, at their choice of lighthouse locations. The prize break must be availed of within 12 months of winning.





Great Lighthouse of Ireland





10 posters to be won

Every entry will be entered in a draw to win one of 10 fabulous posters by award-winning author and illustrator, Roger O'Reilly. The collection of almost 90 lighthouses of Ireland is available on www.IrelandPosters.ie As shown here the posters capture the uniqueness of each lighthouse setting. They are great for framing and bring wild and natural Ireland into any room where they hang.

Winners of the posters will also be selected on Friday, October 16, and they can select which lighthouse poster they wish to receive as their prize from IrelandPosters.ie.

Terms and Conditions

 You must be aged 18 or over to participate.

HIN

- The survey must be completed online no later than Friday, October 9, 2020.
- The survey may only be completed once. Entering more than once will disqualify from the opportunity to win the prize.
- One lucky winner will be selected from the survey returns and will be selected on Friday, October 16, 2020.
- The '3-night Lighthouse Holiday Break' must be availed of within 12 months of winning the prize (dates subject to availability at the selected lighthouse).





Welcome to Ireland's West WILD ATLANTIC WAY Derry Larr Signature Discovery Point Belfast Airport Bunbeg The Shannon Estuary Way Belfast Donegal Airport Gweedore Blue Flag Beaches **∱**•Sligo Aran Is. Car Ferry Crossing Dungloe Ireland West Dublin For details on Airport 🔝 **Attraction** Glenties Athlone Galway Dublin • Offers & Events Ardara YourDailyAdventure.com Shannon Airport • Limerick 3 Teelin Kilkenny Killybegs Waterford Rosslare ★Kerry Airport Donegal Bay Cork Cork Airport Bundoran Glencar Rosses Erris Hd. Point Killala 10 (8 Belmullet SLIGO Collooneve **Bangor Erris** Ballymote Ballina /13 Lough Ballycroy Charlestown Boyle Swinford 15 [16] NORTH Castlebar Ballaghaderreen ATLANTIC Kiltimagh. Knock OCEAN Castlerea Vestport Roonagh Louisburgh Tulsk Ballyhaunis Claremorris Inishbofin Is eenane Mask Ballinrobe Cleggan Letterfrack Cong National Park Tuam Elifder 3839 Qughterard Roscahille **Opening Dates and Times** Athenry Opening Dates and Times are subject to change Rós A'Mhil and may vary throughout the seasons and by day of week. Establishments indicating 'open yearround' may still close, for instance, on Christmas Day. We recommend you verify dates and times oughrea directly with each featured establishment, Kinyara particularly if travelling distances. Entertainments Ballyvaughan operate subject to demand and pre-booking is normally required. Carron Carron Gort Lisdoonvarna **Admission Rates** The admission rates quoted in this publication Liscannor Lahinch Ennistymon are the normal rates for individual adult admissions, children and families, Many of the featured attractions and entertainments **Ennis** do offer special rates for groups, students and Milltown Malbay Balling seniors. The rates quoted are the 2020 rates as Quin Killaloe 🗸 submitted by the individual businesses. **Errors and Omissions** Bunratty Kilkee SHANNON Doonbeg Every care has been taken in the compilation of Shannon IMERICK this guide to ensure its accuracy and compliance Kilrus with the consumer protection laws of Ireland. Kilcornon Glance Promotions cannot accept responsibility for Carrigaholt oynes Askeaton errors or omissions, but where such are brought Pallasgreen to our attention future editions will be amended Loop Head Adare accordingly.

Malin Hd. Fanad Hd Carndonagh Greencastle Moville • Magilligan Point Buncrana Creeslough imavady LONDONDERRY Letterkenny DERRY Lifford Strabane Ballybofey Newtownstewart Castlederg Donegal Creggan Omagh. Pomeroy Ballyshannon **Dromore** Belleek Irvinestown Enniskiller Monaghan Manorhamilton Upper 1 Lough Clones Drumkeeran Lough Belturbet ⚠ Arigna Ballinamore • Milltown Cootehill Drumshambo 0 20 2 Cavan Fenagh Carrick-on-Shannon Bailieborough Virginia Strokestown Granard ongford Oldcastle Lanesborough Castlepollard Roscommon Delvin Lough Ballymahon Mullingar Kinnegad **Athlone** Moate Clara Ballinasloe Edenderry Tullamore Clonmacnoise Kilcormac Portarlington Banagher Portumna Mountmellick Birr Portlaoise Terryglass Borrisokane Roscrea Mountrath Abbeyleix Nenagh Templemore Durrow Castlecomer Urlingford Kilkenny Thurles B. Holycros

Contents



LU	Please pass on or recycle when finis	hed.
Ref A	Attraction See pa	ge
0 F	anad Lighthouse	7
B (Glenveagh National Park	7
	Slieve League Cliffs	8
	Blue Flag Beaches of Donegal	8
_=	Glebe House & Gallery	9
	Newmills Corn & Flax Mills	9
	Donegal Castle Glencar Waterfall	10
	Parke's Castle	10
$\overline{}$	Fenagh Visitor Centre	10
$\overline{}$	Sligo Abbey	11
_	Carrowmore Megalithic Cemetery	11
(<u>P</u>)	Drumcliffe Church & W.B. Yeats Grave	11
<u>B</u> I	Eagles Flying	12
$\overline{}$	Arigna Mining Experience	12
-	Boyle Abbey	13
$\overline{}$	Lough Key Forest & Activity Park	13
	Zipit Forest Adventures The National Famine Museum	14
_	Strokestown Park	15
100	Corlea Trackway Visitor Centre	15
20 [Drumlane Abbey & Round Tower	16
	The Cathedral of Saint Patrick	
_	and Saint Felim	16
	Blue Flag Beaches of Mayo & Sligo The Jackie Clarke Collection	17
$\overline{}$	The Father Peyton Centre	18
$\overline{}$	Céide Fields	19
$\overline{}$	Achill Island	19
20 (O'Malley Ferries Clare Island	_
_	and Inishturk Island	20
	nishturk Island	20
_	Westport Cruises	21
	Westport House National Museum of Ireland	21
	Jeremiah Higgins	23
	Clare Island Ferry—O'Grady's	23
-	The Sheep & Wool Centre	25
34 F	Cillary Adventure Company	25
35 [Delphi Resort	26
9 E	Blue Flag Beaches of Galway	26
30 H	(ylemore Abbey	27
	Clifden	27
	Glengowla Mines & Working Farm Experience	28
_	Aughnanure Castle	29
_	onad Cultúrtha an Phiarsaigh, Conamara	
$\overline{}$	Legend of the Claddagh Ring	29
42 (Great Escape Rooms	30
43 (Galway Atlantaquaria	30
44 1	Trad on the Prom	31
45 /	Aran Island Ferries	32
	Aran Islands	32
_=	Portumna Castle & Gardens	33
_	Athenry Castle	33
_	Burren Nature Sanctuary & Café	34 35
	Saint Mary's Cathedral Stonehall Wildlife Park	35
	Foynes Flying Boat & Maritime Museum	35
	Special Discoveries	_
	—Great Walking Trails 36/	
	Special Discoveries—Festivals	38
	A–Z Index	39

Ireland's West is a place to get away from it all. There are places in Ireland's Western Regions where you can face into the breeze and listen to nothing but the Atlantic Ocean crashing, places where you can hear the actual sound of silence....

Cead Mile Fáilte

a Hundred Thousand Welcomes – to Ireland's West

With a backdrop of the Atlantic Ocean to its west and the mighty River Shannon to its east, Ireland's West is renowned for its great beauty, activity, history and for its wealth of great visitor attractions and entertainments.

This free publication aims to enhance your visitor experience.

Plenty of choice

Variety is the essence of a good holiday and Ireland's West certainly provides a wide range of attractions and visitor experiences from historic houses and museums, castles and monastic sites, adventure parks and island boat trips, through to traditional Irish music and dance.

Detailed information is included on each attraction and visitor experience including eircodes and sat nav co-ordinates, opening times and admission rates.

Enjoy!

Finally, we do hope that you take the time to explore the rich heritage and delights of Ireland's West and that your 'Daily Adventure' is a rewarding and enjoyable one.

Guides for other regions in Ireland are widely available.

We would welcome your feedback on the guide to info@glancepromotions.ie





This brand is a trademark of Fáilte Ireland and is used in this publications with their permission.



Published by



Publisher, John Rice.
Published by Glance Promotions,
Tipperary, Ireland.
Tel: 061-338588,
info@glancepromotions.ie
www.glancepromotions.ie

Design: OpticNerve.ie

Associate Member of



First European Member of



The International Association of Visitor Information Providers

Available from



Tourist Information Offices



Fanad Lighthouse

Fanad, Co. Donegal

A Great Lighthouse of Ireland



Standing between idyllic Lough Swilly and Mulroy Bay, Fanad Lighthouse has been voted one of the most beautiful lighthouses in the world.

With its location in the Donegal Gaeltacht (an Irish speaking area) on the eastern shore of the windswept Fanad Peninsula, it's little wonder that this lighthouse is a Wild Atlantic Way highlight.

Give yourself plenty of time to take in this coastal cornertime to take in the sensational. rugged scenery and to really explore the wild and wonderful natural world around you. Lough Swilly, a glacial fjord, is regularly visited by whales. porpoises and dolphins.

Learn more about Fanad Lighthouse by taking a guided tour, during which you can climb to the top of the tower for spectacular 360 views of land and sea. There's a craft shop with a range of unique and local gifts and a café with a view that's hard to beat. Or to truly get away from it all, enjoy a relaxing stay at one of the characterful lightkeepers' houses.

To plan more visits to Great Lighthouses of Ireland see www.areatliahthouses.com



Fanad Lighthouse Fanad, Co. Donegal, F92 YCO3 Tel· NR3 RN9 1199 Intl: +353 83 809 1199 info@fanadlighthouse.com www.greatlighthouses.com www.fanadlighthouse.com



Location

Located on the Eastern shore of Fanad Peninsula



SatNav: Latitude/Longitude 55.2761,-7.6319

Opening Times

Apr, May, June & Sept: Tues to Sun, 10:00-17:00h Jul & Aug: Open 7 days a week, 10:00-18:00h Oct to Mar Limited opening hours. Please check website



Admission Rates

Adult €10, Child €3, Child (U5) Free Family (2+2) €22, (2+3) €25



Information

Online booking www.fanadlighthouse.com Children must be 1.2m to climb tower



Parking on site









Glenveagh National Park Pairc Náisiúnta Ghleann Bheatha

Letterkenny, Co. Donegal

Conserving plants, animals and landscapes



Glenveagh National Park lies in the heart of the Derryveagh Mountains in the North-West of County Donegal. It is a remote and hauntingly beautiful wilderness of rugged mountains and pristine lakes. The Park, over 16,000 hectares is the former Glenveagh Estate, including most of the Derryveagh Mountains.

The wild setting around Lough Veagh hosts the largest herd of Red Deer in Europe and since 2001 is home to Ireland's only Golden Eagles.

The Castle is surrounded by extensive, ornate and renowned gardens, with a rich variety

of trees, shrubs and flowers from around the world.

There is a beautifully located tearoom in the castle courtyard open all year round, where one can enjoy delicious home baking freshly made in the castle kitchen.

Contact



Glenveagh National Park Churchill. Letterkenny Co. Donegal, F92 P993 Tel: 076-100 2537 glenveaghbookings@ahg.gov.ie www.glenveaghnationalpark.ie



Location

24km north-west of Letterkenny and can be reached via the villages of Kilmacrennan or Churchill

SatNav: Latitude/Longitude 55.0595, -7.9393



Opening Times

The park is open all year round Visitor facilities: 09:00-17:00h



Admission Rates

National Park & Visitor Centre: Free Castle Tour: Adult €7, Senior/ Student/Child (6+yrs) €5, Family €15 Admission to castle is by guided tour only and takes aprox. 30mins



Parkina On-site car park

Adventure .com





Slieve League Cliffs

Teelin, Co. Donegal

One of the highest and finest marine cliffs in Europe

Slieve League Cliffs, situated on the south west coast of Donegal, are one of the highest and finest sea cliffs in Europe.

At 601 metres (1,972 ft) views from here include Donegal Bay and surrounding counties Leitrim, Sligo and Mayo. To the west is the Atlantic Ocean, and North west is Rathlin O'Byrne Island and Glencolmcille. Nearby is Benbulbin with its megalithic tombs and mythical links to Finn McCool and the Fiona of old, and Knoch na Rí at Carrowmore where one of the largest and oldest known Neolithic cemeteries in Europe lies.



Please remember when visiting, not to disturb the monuments of Irish cultural heritage. There are no fences, so please respect the area.

If you wish to learn more, visit the Slieve League Cliffs centre.





Contact

Slieve League Cliffs Teelin, Co. Donegal, F94 DH92 Tel: 074 973 9077

www.slieveleaguecliffs.ie

45 mins from Donegal Town on the N56 and R263 20 mins from Killybegs on the R263

SatNav: Latitude/Longitude 54.6343. -8.6460

Information Café & Craft Shop

Parking Car parking available





Blue Flag Beaches of Donegal

Enjoy a day at the beach

The spectacular beaches of Donegal offer world renowned surf and long sandy shores. With many beaches meeting the Blue Flag standard you are certain to be never far from a great day out at the beach.

The miles of beaches available are great for swimming, walking, exploring rock pools, wind-surfing, kite-surfing and all sorts of beach fun.

The Blue Flag is an international award for beach excellence. It is presented to beaches, which have excellent water



quality, which provide a range of services and visitor facilities, and which fulfil other specified criteria including environmental management, litter control and education.

If you enjoy the great outdoors, there's no better place for a holiday. There's so much to see and do!



For up-to-date listings of current Blue Flag Beaches please visit www.blueflagireland.org

SatNav: Latitude/Longitude Carrickfinn: 55.0438, -8.3401 Culdaff: 55.2859, -7.1651 Downings: 55.1945, -7.8340 Fintra: 54.6523, -8.4951 Killahoey: 55.1885, -7.9553 Magherawardan: 55.1824, -7.6057 Marble Hill: 55.1771, -7.9024 Murvagh: 54.5945, -8.1646 Portnoo/Naran: 54.8400, -8.4631 Rathmullan: 55.1267, -705538 Rossnowlagh: 54.5510, -8.2111 Shroove: 55.2295, -6.9318





Glebe House & Gallery

(The Derek Hill Collection)

Letterkenny, Co. Donegal

A Regency House dated 1828, set in woodland gardens, decorated with William Morris textiles, as well as Islamic and Japanese art. The collection includes 300 works by leading 20th century artists; Picasso, Kokoshka and also Irish and Italian artists. Exhibitions are shown in the adjoining gallery. Access to ground floor of the Gallery for people

with disabilities.



WILD ATLANTIC WAY

WILD ATLANTIC WAY

WILD ATLANTIC WAY

Glebe House and Gallery Churchill, Letterkenny Co. Donegal, F92 WP70 Tel: 074-913 7071 glebegallery@opw.ie www.heritageireland.ie



SatNav: Latitude/Longitude 54.9520. -7.7308



Opening Times Please see www.glebegallery.ie for detailed opening times



Admission Rates Adult €5. Senior €4 Child/Student €3, Family €13 Gallery Free of Charge




Parking Car & coach parking available

Newmills Corn & Flax Mills

Letterkenny, Co. Donegal 11 to the parties of

With the oldest surviving building said to be 400 years old this whole complex is an interesting reminder of a stage in the industrial development of Ireland, which has given way to a more sophisticated, but far less fascinating technology. Experience the pleasure of seeing one of the largest waterwheels in Ireland in action as it drives the machinery of the corn mill.

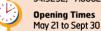




Newmills Corn and Flax Mills Churchill Road, Letterkenny Co. Donegal, F92 F205 Tel: 074-912 5115 newmills@opw.ie www.heritageireland.ie



SatNav: Latitude/Longitude 54.9292, -7.8082



Daily 10:00-18:00h Last admission 45 mins before closing



Parking Parking available

Donegal Castle

Donegal Town, Co. Donegal

Built by the O'Donnell chieftain in the 15th century this Castle has extensive 17th century additions. It is furnished throughout and includes Persian rugs and French tapestries. Information panels chronicle the history of the Castle owners from the O'Donnell chieftains to the Brooke family. Limited access for people with disabilities.





Donegal Castle Donegal Town, Co. Donegal, F94 P996 Tel: 074-972 2405 donegalcastle@opw.ie

www.heritageireland.ie



Opening Times

Easter to mid-Sept, Daily 10:00-18:00h Mid-Sept to Easter, Thurs to Mon 09:30-16:30h Last admission 45 mins before closing



Admission Rates Adult €5 Senior/Group €4 Child/Student €3. Family €13



Car & coach parking available close to site



Glencar Waterfall

Glencar, Co. Leitrim

Glencar Waterfall is 50ft high and is situated in the Glencar Valley. It served as an inspiration to William Butler Yeats and he mentioned it in his famous poem "The Stolen

The waterfall is very impressive after rainfall and can be viewed from a lovely wooded walk area. Near the waterfall you will find picnic areas, a children's playground, café facilities, tourism information and ample parking.





Contact Glencar Waterfall Glencar, Co. Leitrim, F91 PY6A www.leitrimtourism.com/stories/



SatNav: Latitude/Longitude 54.3403, -8.3731



Parkina Free car parking

alencar-waterfall/

Parke's Castle

Fivemilebourne, Co.Leitrim المعالم المعالم

A restored plantation castle of the early 17th century, once the home of Robert Parke. The Courtyard grounds contain evidence of an earlier 16th century Tower House structure once owned by Sir Brian O'Rourke who was executed at Tyburn, London in 1591. The Castle has been restored using Irish oak and craftsmenship. Ground floor access for visitors with disabilities.



Contact

Parke's Castle Kilmore, Fivemilebourne Co. Leitrim, F91 FP71 Tel: 071-916 4149 parkescastle@opw.ie www.heritageireland.ie



SatNav: Latitude/Longitude 54.2649, -8.3342



Mar 26 to Sept 30 Daily 10:00-18:00h Last admission 45 mins before closing



Admission Rates Adult €5, Senior/Group €4



Car & coach parking available close

Fenagh Visitor Centre

Ballinamore, Co. Leitrim

Fenagh is steeped in history, with two abbeys and significant archaeological sites in the surrounding fields.

Explanations, descriptions, maps and photographs can be viewed in the Heritage Centre, which capture and depict these local treasures beautifully. Dolmen Café and kids play area on-site



Fenagh Visitor Centre Fenagh, Ballinamore Co. Leitrim, N41 E2R6 Tel: 071-964 5590 fenaghvisitorcentre@gmail.com www.fenagh.com

SatNav: Latitude/Longitude 54.0207, -7.8413



Mon to Fri 10:00-17:30h Sat and Sun 12:00-17:30h Closed B/Hols



Information Heritage Centre, on-site café



Parking Ample parking is available



Sligo Abbey

Abbey Street, Sligo

Known locally as the Abbey, this Dominican Friary was founded in the 13th century. The site contains a wealth of carvings including Gothic and Renaissance tomb sculptures, well preserved cloister and the only sculptured 15th century high altar to survive in any Irish monastic church. It will inspire and enlighten it's visitors. Access is by stone stairway.



WILD ATLANTIC WAY Contact



Contact Sligo Abbey Abbey Street, Sligo, F91 K796 Tel: 071-914 6406 sligoabbey@opw.ie www.heritageireland.ie



SatNav: Latitude/Longitude 54.2710, -8.4700



Opening Times
Mar 26 to Oct 28
Daily 10:00-18:00h
Last admission 45 mins before closing



Admission Rates
Adult €5, Senior/Group €4
Child/Student €3
Family €13



Public car park close to site

Carrowmore Megalithic Cemetery

Carrowmore, Sligo

The largest cemetery of megalithic tombs in Ireland, with monuments ranging from 5000 to 5800 years old. Archaeologists have recorded over 60 tombs of which 30 are visible. A restored cottage houses an exhibition relating to the site. Access to the tombs may be difficult for people with disabilities. Visitors are advised to wear shoes suitable for uneven terrain.



WILD ATLANTIC WAY

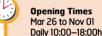
Visiting



Carrowmore Megalithic Cemetery Carrowmore, Sligo, F91 E638 Tel: 071–916 1534 carrowmoretomb@opw.ie www.heritageireland.ie



SatNav: Latitude/Longitude 54.2509, -8.5193





Adult €5 Senior/Group €4 Child/Student €3 Family €13

Parking Parking available

Drumcliffe Church & W.B. Yeats Grave

Drumcliffe, Co. Sligo

Best known as the final resting place of W.B.
Yeats, Drumcliffe Church is set against the striking backdrop of the Benbulben Mountains. Yeat's grave is marked with a simple headstone with the inscription, "cast a cold eye



on life, on death, horseman, pass by." This was Yeats' self penned epitaph together with the instructions that the grave consist of "no marble, no conventional phrase". The graveyard also contains a high cross and nearby is the site of a 6th Century Columbian monastery.

Visiting



Drumcliffe Church & W.B. Yeats Grave Drumcliffe, Co. Sligo www.discoverireland.ie



open daily 09:00–18:00h

Opening TimesDrumcliffe Tea House and Craft Shop

Information
Tea House and Craft Shop offers
homebaking and quality crafts



Coach and car park



Eagles Flying Irish Raptor Research Centre

Ballymote, Co. Sligo

Get up close to the masters of the sky

The multi awardwinning attraction for all the familyexcitement, fun, photo opportunities and much more at affordable prices.

Ireland's largest Bird of Prey Centre offers the incomparable experience of being up close to eagles, falcons, owls and vultures.

A vast variety of Birds of Prey, some of them with a wingspan of 3 metres, and many other animals are waiting for you.

The interactive and highly entertaining Bird Shows start at 11:00h and 15:00h, every day.



Some members of the audience have the chance to have a bird landing on their own hand.

Before and after the show enjoy guided tours through the centre, watch birds in aviaries, cuddle animals in the Petting-Zoo or walk the park lands. In case of rain the show is available in the purpose built Indoor Arena.



Contact **Eagles Flying** Ballymote, Co. Sligo, F56 P089 Tel: 071-918 9310 www.eaglesflying.com

Location

From Dublin/Sligo (N4), take the N17 for Galway at Collooney, after having crossed Ballinacarrow, take 1st official road left. Follow the signs for Eagles Flying. From Galway, take N17 to Sligo Having passed Achonry, drive another 6km and turn right as soon as the old walls of Temple House end. Follow the signs for Eagles



SatNav: Latitude/Longitude 54.1021, -8.5728

Opening Times Apr 01 to Nov 07: 10:30–12:30h and

14:30-16:30h everyday Shows start at 11:00 and 15:00h (2 hour programme)



Information Fully wheelchair accessible

Free parking for cars and coaches







Arigna Mining Experience

Carrick-on-Shannon, Co. Roscommon

One of Ireland's unique attractions

The Arigna Mining Experience will certainly appeal to those looking for a day out with a difference.

Now a popular tourist destination, the visitor centre preserves the energy heritage of this area, and provides visitors with an insight into coal mining life as it was in the Arigna Valley for centuries.

With an ex-Miner as your tour-quide, the visit to the museum includes a DVD presentation, a photographic exhibition, an exhibit area and an underground tour to the



mine's coal face where lighting and sound effects add to the reality of the experience. The centre is fully accessible and is an all-weather facility.

The Arigna Mining Experience and its world class tour is close to the borders of Sligo, Leitrim and Fermanagh.

Arigna Mining Experience Carrick-on-Shannon Co. Roscommon, N41 YP78 Tel: 071-964 6466 tours@arignaminingexperience.ie www.arignaminingexperience.ie

19km from Carrick-on-Shannon (R280), 40km from Sligo (R284), 55km from Enniskillen, 145km from Galway (via Boyle)

SatNav: Latitude/Longitude 54.0771, -8.1202

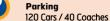
Opening Times Open 7 days a week all year

10:00-17:00h **Admission Rates**

Adult €10, Child €6 Senior/Student €8 Family (2+3) €33

Groups 20+ €7pp Information

Gift shop & Coffee shop serving hot and cold Lunches/Snacks, Tea/ Coffee













Boyle Abbey

Boyle, Co. Roscommon

Impressive Cistercian Monastery

A well preserved Cistercian Monastery founded in the 12th century. Though mutilated in the 17th & 18th centuries when it was used to accommodate a military garrison, Boyle Abbey retains its ability to impress

visitors as one of the most formidable of the early Cistercian foundations in Ireland. Some of the abbev's structures are still intact. It was built in a period of transition between two architectural movements and one of the arches is clearly



in Romanesque style, and the other in Gothic. Parts of the abbey have been restored including the 16th-century gatehouse. Restricted access for people with disabilities.



Contact

Boyle Abbey Boyle, Co. Roscommon, F52 XE16 Tel: 071-966 2604 boyleabbey@opw.ie www.heritageireland.ie



In Boyle town, off the N4 (Dublin-Sligo Road) SatNav: Latitude/Longitude



53.9737, -8.2969 **Opening Times**

Mar 26 to Sept 23 Daily 10:00-18:00h Last admission 45 mins before closina



Admission Rates

Adult €5, Senior/Group €4 Child/Student €3 Family €13



Information

Check in advance for seasonal



Parking

Car & coach parking available close





Lough Key Forest & Activity Park

Boyle, Co. Roscommon



Enter a world of Adventure—Fun activities for all

Younger children will enjoy hours of fun on the stimulating play equipment in the Adventure Play Kingdom. Go back in time as you are quided through the 19th century servant tunnels on the Lough Key Experience and get lost among the foliage as the Tree Canopy Walk gently rises 9m above the woodland floor.

New for 2020—new Boda Borg challenges. Boda Borg is a unique weather independent activity with innovative challenges, requiring countless skills, teamwork, trial and error to survive the quests. Boda Borg is suitable for adults and children alike from age 7 to the young at heart! Take in the spectacular vistas of Castle Island from the Lakeside Café,



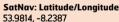
while indulging in homemade delights, confectionery, tea and coffee. Reacquaint yourself with nature on the many trails along the water's edge and throughout the 350 hectares of parkland. Caravan and Camping Park on-site. Also on site is a 50 Berth Marina, Bike Hire, Segway Glides, Mini Jeep Safari and High Wire Course.



Lough Key Forest & Activity Park Rockingham, Boyle Co. Roscommon, F52 PY66 Tel: 071-967 3122 info@loughkey.ie www.loughkey.ie



Just off the N4 (Dublin-Sligo Road) 5 mins from Boyle town and 10 mins from Carrick-on-Shannon





Opening Times

March: Wed to Sun 10:00-18:00h April. May & June: Open 7 Days 10:00-18:00h July & August: Open 7 Days 10:00-19:00h Sept & Oct: Wed to Sun 10:00-18:00h Nov to Feb: Wed to Sun 10:00-17:00h Open outside of these hours, subject



Admission Rates

Call for details

to prebooking















Exhilarating Treetop High Ropes Adventure

Zipit is located in the stunning Lough Key Forest Park. With an indoor activity centre, lakeside café and a 50 berth Marina, you can enjoy a full day's activity in the park.

Zipit Forest Adventures is an exciting day out for all the family or anyone looking for an exhilarating and challenging outdoor activity in a natural setting. Ireland's first Treetop High Ropes Course with over 1.6km of activities and over 900 metres of Ziplines. Climb high into the treetops, swing into cargo nets, surf with a difference or try cycling a bike over a narrow treetop bridge before zipping down one of the many ziplines.

Qualified instructors will give you a safety briefing to explain the features of the course and equipment. You have

a maximum of four hours, enough time to complete at least three circuits. The five circuits are suitable for different heights, ages and abilities and if you need any help or encouragement the instructors are never far away.

Other courses:

Tibradden Wood—Dublin 16 Farran Forest Park—Cork Telephone 051-858 008



Good to Know

Zipit Lough Key covers 1.6km of treetop activities. There are over 92 activities between platforms in the trees. Over 900m of ziplines in total. The longest zipline is 150m. Five Circuits ranging from 1-15 metres. Each circuit is customised and designed with graded difficulty levels. As you progress from tree to tree the challenge increases as you continue at your own pace. Zipit Forest Adventures is a member of the European Ropes Course Association.

Zipit Forest Adventures Lough Key Forest Park, Boyle Co. Roscommon, F52 Y597 Tel: 051-858 008 info@zipit.ie

www.zipit.ie

Location

Just off the N4 (Dublin-Sligo Road) 5 mins from Boyle town and 10 mins from Carrick-on-Shannon

SatNav: Latitude/Longitude 53.9840, -8.2397

Opening Times

Open Feb to Nov (availability shown online) Group bookings call 051-858 008 Open 7 days May to Aug Open School Mid-term breaks, Easter and B/Hols See website for full opening hours

Admission Rates

Discounted Online Prices 7-8yrs €15, 9-11yrs €25 12-14 yrs €30, 15+ yrs €35 Group discounts available Min. Height Restriction of 1 metre

Min. age 7yrs Information

Lakeside Café 50 Berth Marina, Caravan Park

Parking

Coach and car parking charge €4 coins or tokens











The National Famine Museum Strokestown Park

Strokestown, Co. Roscommon

Telling the story of the Irish Great Hunger



The 18th century Strokestown Park House was where the first landlord was assassinated during the Famine period after his tenants emigrated on some of the worst coffin ships. Through original documents and personal accounts the National Famine Museum Strokestown Park helps

visitors to reflect on Ireland's darkest time. A tour of the house gives an intimate insight into life in The Bia House. upstairs and downstairs.

The walled garden takes you back to

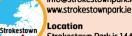
the glorious surroundings of a planned Georgian estate and gives a unique insight into horticultural practices and garden architecture from the 1740s to the present day.

The National Famine Museum Strokestown Park is an Irish Heritage Trust property.



Contact The National Famine Museum Strokestown Park, Strokestown

Co. Roscommon, F42 H282 Tel: 071-963 3013 info@strokestownpark.ie



Location Strokestown Park is 144km from Dublin & 23km from Longford on N5



SatNav: Latitude/Lonaitude 53,7771, -8,0979



Opening Times Mar 17 to Oct 31, 10:30-17:30h Tours three times daily Nov 01 to Mar 16, 10:30-16:00h Tours once daily



Admission Rates

Strokestown Park House: Guided Tour. The National Famine Museum: Self-Guided. Victorian Walled Gardens: Self Guided Adult €14, Child €6, U5yrs Free Concession/Senior/Student €12.50 Family Ticket (2+4) €29



Information

Strokestown Park Gift Shop stocks a selection of Books, Gifts, Souvenirs, Jewellery and Local Crafts. The Strokestown Park Café is open daily



Parkina Free parking









Corlea Trackway Visitor Centre

Kenagh, Co. Longford

See an Iron Age bog road

The centre interprets an Iron Age bog road that was built in the year 148 B.C. The oak road is the largest of its kind to have been uncovered in Europe. Similar trackways have been found in Germany, the Netherlands and Britain none compare to the trackway at Corlea. It is heavier than any other prehistoric road in Europe.

According to the experts who excavated Corlea Trackway it would have been built to allow the passage of wheeled vehicles. Inside the interpretive centre, an 18m stretch of the preserved trackway is on permanent display in a hall specially designed to preserve the ancient wooden structure.





Contact

Corlea Trackway Centre Kenagh, Co. Longford, N39 XE16 Tel: 043-332 2386 ctrackwayvisitorcentre@opw.ie www.heritageireland.ie



3km from Kenagh village and accessed on the Lonaford-Kenagh road, R357



SatNav: Latitude/Longitude 53.6127, -7.8454

Opening Times Apr 02 to Oct 06

Daily 10:00-18:00h Last admission 45 mins before closing



Admission Rates Free of Charge Information











Drumlane Abbey & Round Tower

Milltown, Co. Cavan

An ancient monastic site



Overlooking Garfinny Lough, the Abbey, Church and Round Tower believed to have been founded by St. Colmcille, date back to 555 AD. Originally wooden buildings, these were replaced by stone in the 12th Century, and later added to in the 15th Century. Different types of stone were used in each century. which can clearly be seen when viewing the Round Tower. Towers were erected between the 5th and 13th centuries and are of Christian and ecclesiastical origin. They served as belfries and security for secret utensils. books, relics and

other valuables in case of sudden attack. The entrance to the tower is about 9 feet from the ground. Breath-taking views over the lake, along with the peaceful countryside, make this site a wonderful natural retreat.



Drumlane Abbey & Round Tower Milltown info@thisiscavan.ie



Located just outside the village of Milltown



SatNav: Latitude/Longitude 54.0583, -7.4790



Parking available on-site

www.thisiscavan.ie

The Cathedral of Saint Patrick and Saint Felim

Farnham Street, Cavan

An historic and spectacular Cathedral

Also known as Cavan Cathedral, this Roman Catholic cathedral is located in Cavan town. With its 68m spire and flanking domes, this is one of the most impressive and eye-catching buildings in the town. Completed in 1942 the vast interior is shaped like a basilica and extensive use is made of different colours of marble. The cathedral houses many fine examples of ecclesiastical art and is neoclassical in style with a single spire. The portico consists of a tympanum supported by four massive columns of Portland stone with Corinthian caps. The tympanum figures of Christ, St Patrick and St Felim were created by the Dublin sculptor, Edward Smith. The



twenty eight columns in the Cathedral, the pulpit on the south side and all the statues are of Pavinazetto marble and came from the firm of Dinelli Figli of Pietrasanta in Italy.



The Cathedral of Saint Patrick and Saint Felim Farnham Street Cavan



Co. Cavan, H12 X977 Tel: 049-433 1496 pastoralcentre@kilmorediosese.ie www.kilmoredoc.ie



Location





Information Mass times Sun: 10:00 & 11:30h Sat: 19:30h



Parkina Pay & display street parking, car parks also available





Blue Flag Beaches of Mayo & Sligo



Enjoy a day at the beach

With such an extensive coastline around Mayo & Sligo, you would expect to find quality beaches... and you won't be disappointed. The naturally stunning formations of the coastline provide long stretches of golden sand and impressive sand dunes. With several beaches meeting the Blue Flag standard you are certain to never be far away from a great day out at the beach. The miles of beaches are great for swimming, exploring rock pools and all sorts of beach fun. There are plenty of water activities to be enjoyed from subaqua, sailing, diving, rowing, canoeing, land yachting and surfing. Go dolphin or whale watching or relax with the many

boat experiences and cruises available. If you enjoy the great outdoors, there's no better place for a holiday or a day out. There's so much to see and do!



lisiting

Contact

For up-to-date listings of current Blue Flag Beaches visit www.blueflagireland.org

SatNav: Latitude/Longitude

Mayo Clare Island: 53.8003, -9.9521

Elly Bay: 54.1612, -10.0838 Mullaghroe: 54.1431, -10.0701 Silverstrand Dugort: 54.0123, -10.0178 Keem: 53.9666, -10.1936 Keei: 53.97186, -10.0736 Dooega: 53.9213, -10.0252 Mulranny: 53.8999, -9.7759 Carrowmore: 53.7697, -9.8211 Ross Killala: 54.2326, -9.1980

Rosses Point: 54.3093, -8.5720





The Blue Flag Programme

The Blue Flag is an international award for beach excellence. It is presented to beaches which have excellent water quality, which provide a range of services and visitor facilities, and which meet other specified criteria including environmental management, litter control and education.



The Jackie Clarke Collection

Ballina, Co. Mayo

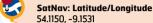
The award winning Jackie Clarke Collection—one man, 100,000 items—spanning 400 years of Irish history. Located in a restored 19th century bank in the centre of Ballina with a newly designed walled garden. Special features of the attraction include a memory booth where you can record your own memories and interactive touch-screens throughout. Suitable for all ages.



WILD ATLANTIC WAY

Contact

The Jackie Clarke Collection Pearse Street, Ballina Co. Mayo, F26 A368 Tel: 096-73508 clarkecollection@mayococo.ie www.clarkecollection.ie



Opening Times

Tues to Sat, 10:00-17:00h Specialist tours can be booked in advance

Information

Entrance is located at the side of the building on Walsh Street

Street parking pay & display Coach parking available

The Father Peyton Centre

Attymass, Ballina, Co. Mayo

Commemorating 'The Rosary Priest'

The Father Peyton Memorial Centre is dedicated to the life of Venerable Patrick Peyton, a local man who became known worldwide as 'The Rosary Priest'.

Discover how this humble priest harnessed the power of Hollywood to motivate and

inspire the movie stars, who put their considerable influence behind his simple message 'The Family that Prays Together Stays Together'.

He recognised the potential of future greats giving George Lucas of Star Wars fame and James Dean their first



film credits in his Hollywood studio 'The Family Theatre'.

The centre is nestled at the foot of the scenic Ox Mountains and surrounded by lakes and the River Moy, which is beautifully maintained by the local angling association. Tourist Accommodation and Self-Guided Loop walks available.

Contact

The Father Peyton Centre Attymass, Ballina Co. Mayo, F26 X884 Tel: 096-45374 info@fatherpeytoncentre.ie

www.fatherpeytoncentre.ie

10km south of Ballina, at the foot of the Ox Mountains

SatNav: Latitude/Longitude 54.0499, -9.0841

Opening Times

All Year: Mon to Fri 09:30-17:30h Apr to Sept: Sat & Sun 12:00-17:30h

Admission Rates

Free Entry

Information Souvenir & Book Shop

Dining Room, Free WiFi Wheelchair accessible

Parking

Free car parking







Ballina, Co. Mayo

Ballina is a haven for fishing, sea-angling and golf, or enjoy a quiet stroll in the peaceful surrounds of the 200 acre Belleek Woods close to the River Moy.







Céide Fields

Ballycastle, Co. Mayo



Contact

Céide Fields Ballycastle, Co. Mayo, F26 PF66 Tel: 096-43325 ceidefields@opw.ie www.heritageireland.ie

8km west of Ballycastle on R314 SatNav: Latitude/Longitude



Ballycastle

54.3051, -9.4569



Daily 10:00-17:00h Last tour 1 hr before closing **Admission Rates**

Adult €5, Senior/Group €4 Child/Student €3 Family €13



Leaflets available in English, Irish, French & Italian

Parking Parking available







Beneath the wild boalands of North Mayo lies the Céide Fields, covered by a natural blanket boa with its own unique vegetation and wildlife. Consisting of field systems, dwelling areas and megalithic tombs, the Céide Fields is the most extensive Stone Age monument in the world. The stone walled fields, extending over thousands of acres are almost 6,000 years old, the oldest known in the world.

The Visitor Centre has won several awards, including the Gold Medal for architecture. It is located beside some of



the most spectacular cliffs and rock formations in Ireland and a viewing platform is positioned on the edge of the 110m-high cliff.

Visitors are advised to wear weather protective clothing and footwear suitable for walking on uneven terrain.

Achill Island

Achill Island, Co. Mayo



Activities. Festivals & Events for all the family



trail in Ireland from Achill to Westport. Achill's activities

include: surfing, kayaking, sailing, horse riding, scuba diving, kite surfing, abseiling, climbing, hillwalking, swimming, fishing/ angling, golf, cycling and much more.

If you want relaxation, this is the place for painting, photography, garden tours and island trips, craft and art centres/galleries, spiritual/ health and sport workshops.

Visit www.achilltourism.com for information for all festivals and events throughout the year.



landscapes and several

Blue Flag beaches.

The Great Western Greenway offers cyclists and walkers amazing scenery on this fantastic new route, 42km the longest off-road walking and cycling



hill Island

Contact Achill Tourism Achill Island, Co. Mayo, F28 W9N7 Tel: 098-20400

info@achilltourism.com www.achilltourism.com



SatNav: Latitude/Longitude



Year round Mon to Fri 09:00-17:30h



Parkina Free on-site parking for cars &









O'Malley Ferries Clare Island and Inishturk Island

Louisburgh, Co. Mayo

WILD ATLANTIC WAY

Offering a warm welcome



O'Malley Ferries is a familyrun business operating to Clare Island and Inishturk Island for generations.

Clare Island:

The trip takes 10 minutes on a fast ferry, the True Light. The island has much to offer with its natural beauty, majestic cliffs, scenic walks and its beautiful

golden beach. The island boasts many historical buildings including the castle of Grace O'Mallev (Granuaile) and the Cistercian Abbey.

Inishturk:

The trip to Inishturk takes 45mins on a 97 passenger ferry, Naomh Ciaran II, allowing sufficient

time to capture the panoramic views of the coastline. Inishturk is a haven of peace and beauty steeped in history. The varied terrain, endangered flora and traditional ways make it the perfect getaway from everyday stress and hustle.

O'Malley Ferries Roonagh Pier, Louisburgh, Co. Mayo Tel: 098-25045 086-887 0814 087-660 0409 enquiry@omalleyferries.com

www.omalleyferries.com



Location

Ferry departs from Roonagh Pier, 30 mins from Westport. 1 km from Louisburgh turn right and continue to the end of the pier



SatNav: Latitude/Longitude 53.7618, -9.9037

Sailing Times

Call or check online for sailing times All sailings are subject to weather and other conditions



Ferry Rates

Tickets can be purchased online at www.omalleyferries.com or at the ticket office at Roonagh Pier Please phone for best family and



Parking

Free parking in the large car park at Roonagh Pier





Inishturk Island

Co. Mavo

WILD ATLANTIC WAY

Island of the Wild Boar



Inishturk is a small, beautiful island located 9 miles off the west coast of Mayo. It rises boldly from the wild North Atlantic in wall-like cliffs to the northwest and steep hills to the north. Only 5km by 2.5km in size, the island offers plenty to

do and see: hill walking, scuba diving, angling, fishing, swimming and boat trips to neighbouring islands. Historical places of interest include: Port An Dun, the remains of a 9th Century fort; The Old Church, dating back to the 16th Century; The

Present Graveyard; and The Signal Tower, rising 722ft above sea level. Community Club open daily May to September, where during summer weekends you can enjoy 'ceol agus craic' with some of the finest musicians in Ireland.

Rates quoted are for 2020



Contact Inishturk Island Co. Mayo

www.inishturkisland.com

Access to the island is by ferry and takes about 50 minutes www.clareislandferry.com www.clareislandfastferries.com



SatNav: Latitude/Longitude 53.7040. -10.1135

Opening Times Open all year

Information

Loop walks, sandy beaches & bird watching, make this place an artists naradise





Westport Cruises

Westport, Co. Mayo

WILD ATLANTIC WAY

Discover the World Famous Clew Bay

Daily 90 minute cruises explore the world famous Clew Bay: its 365 islands. thriving seal colony. sites of disaster and battle, Inishqort Lighthouse, the holy mountain of Croagh Patrick & John Lennon's Island (an island hideaway which John Lennon of the Beatles owned & frequented).

Modern passsenger ship has all modern amenities. with a 50 seater heated lounge with panoramic windows from which to take in the sights. Alternatively you can grab some bincoulars and view from the



upper outdoor deck (seating available upstairs too!) .

Clew Bay was home to the infamous Pirate Queen Grace O Malley. Westport Cruises explores the rich history of this formidable woman.



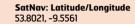
Westnort

Contact

Westport Cruises Westport Horbour Westport, Co. Mayo, F28 KW65 Tel: 098-39192 / 087-606 6146 info@westportcruises.com www.westportcruises.com

Location

Located at Westport Harbour / Westport Quay within Westport Town. It's a 5 minute drive from Westport Town Centre



Sailing Times

Daily Sailings from Apr 01 to Oct 31 Sailing Times available on website

Adult €20, Senior/Student €15 Child (5–17 yrs) €10, U5 Free Family (2+2) €45, Family (2+3) €50 Book online at

www.westportcruises.com

Information

90 Minute Cruise, Guided Commentary, Bar, Café & Toilets Onboard, Indoor & Outdoor Seating

Parking

On-site parking available for both cars & coaches









Westport House

Westport, Co. Mayo

#DiscoverFamilyTime #DiscoverStories

Create memories you'll all treasure at Ireland's most beautiful historic home and estate. It is the perfect destination for a short break whether you're interested in history, walks, gorgeous gardens or family fun. Visitors are welcome to enjoy the stunning grounds for FREE.

The Pirate Adventure Park delivers hours of fun for kids under 12 years with The Pirate Queen's Ship (swinging ship ride), Pirates Plunge (pictured), Kiddie Zipwire, Treasure Island Express and Westport House Train, the Giant Swan Pedal boats, Cannon Ball Run slide, Pirates Den (indoor soft play area), Jump Around and Mini Ferris Wheel, Vortex



Tunnel, Playground, Disc Golf and indoor Tiny Town.

Stay onsite in the 4 star Hotel Westport or 3 star Caravan & Camping Park. Or why not hire a Bell Tent for glamping?

#DiscoverMagicalMemories when you #DiscoverWestportHouse

Contact

Westport House Westport, Co. Mayo, F28 TY45 Tel: 098-27766 info@westporthouse.ie www.WestportHouse.ie

Location

When driving, follow signs to Westport Quay. If walking from town centre, via the NEW pedestrian gate on Church Lane (opposite the new Sentinel statue near the Octagon)

SatNav: Latitude/Longitude 53.8055, -9.5398

Opening Times

Westport House open daily from March 01. Pirate Adventure Park open when the primary schools are closed. Please check www.WestportHouse.ie before you

Admission Rates

Westport House: Adult €13.50, Child €6.50 Pirate Adventure Park: Adult €22.50 Child €22.50, Family of four €70 5% discount on www.WestportHouse.ie 25% off E NEXT DAY FREE when you stay in Hotel Westport OR the Caravan & Camping Park



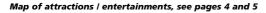
















Our past made present with the **National Folklife Collection**

Set in the spectacular grounds of Turlough Park House, the award-winning National Museum of Ireland - Country Life is a leading visitor attraction in the western region.

The museum houses the National Folklife Collection and provides a fascinating insight into the daily lives of people in rural Ireland, from 1850 to 1950.

A wide range of exhibits and interactive displays appeal to young and old alike. Explore our agricultural and maritime past, traditional trades and crafts, fashion and textiles, religion, festivals, beliefs, and more.

The museum galleries, with no admission fee, are spread over four floors in a modern and architecturally unique building. Next door, visitors can also see Turlough Park House - the 19th century, Gothic style ancestral home of the Fitzgerald Family.

Enjoy coffee or lunch at Brambles Café or browse Irish crafts in the Museum Shop.

Cycling to the Museum

Cycle along the Great Western Greenway cycle route from Castlebar to the Museum.

Bicycle parking facilities available in the Museum grounds.



Castleba

Country Life, Turlough Park Castlebar, Co. Mayo, F23 HY31 Tel: 094-903 1755 tpark@museum.ie

www.museum.ie/country-life

Located in Turlough village, off the N5. Just 8km from Castlebar

SatNav: Latitude/Longitude 53.8840, -9.2125

Opening Times

Tues to Sat: 10:00-17:00h Sun & Mon: 13:00-17:00h Closed Christmas Day and Good Friday

Admission Rates Free admission

Information

Museum shop selling books, gifts, craftware and locally produced

Museum Café offering meals, snacks, hot & cold drinks and free WiFi

Free car parking is available on-site



Ideal for family visits

There is lots for families to do at the Museum. Play and explore in the award-winning woodland playground located in the grounds of Turlough Park or take a fun, family trail through the exhibition galleries. Visit the dress-up station to try on clothes from the 1800s and see if you can guess the object at the handling station! The site is also overlooked by an ancient round tower.





Jeremiah Higgins

Claremorris, Co. Mayo

Ireland's Oldest Shop®



Step back in time when you visit Jeremiah Higgins; Ireland's Oldest Shop®. What started in 1820 as a producer and purveyor of leather goods, soon became a tailor's, draper's and even a general goods store. This living history is continued today by the sixth generation

of the Higgins family who make it their mission to preserve their family legacy. Historic documents are on display alongside oriainal antiques. Family photos are hung over aged glass-clad

countertops. The "Gentleman's Dressing Mirror", reflecting tales of past and present stands upon centuries-old floorboards; whose creaks tell stories of their own. Now the shop stands as it was in the past and sells an eclectic mix of Irish goods, quirky gifts and unusual items.



Contact Jeremiah Higgins Main Street, Claremorris Co. Mayo, F12 V3A8 Tel: 094-937 1000 jeremiah@jeremiahhiggins.com



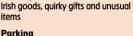
Location In the heart of Claremorris on the main street



SatNav: Latitude/Longitude 53.7194.-9.0010

Opening Times Mon to Wed 11:00-18:00h Fri & Sat 11:00-18:00h Closed Thurs & Sun

Information The shop sells an eclectic mix of





Pay and display on-street parking









Clare Island Ferry— O'Grady's

Louisburgh, Co. Mayo



Clare Island's only all year round daily ferry service



www.clareislandferry.com

The O'Grady Family have been operating a service to Clare Island since 1880.

The "Pirate Queen" is named after the infamous 16th century Grace O'Malley(Granuaile), who lived on Clare Island during the course of her life as a "chief commander and director of thieves and murderers at sea".

The "Clew Bay Queen" licensed to carry 96 passengers takes 20 minutes to make the crossing and is the largest ferry on the Clare Island service. The "Sea Sprinter" is licensed to carry 35 passengers and takes 10 minutes to make the crossing.

The journey gives enough time to view and photograph a most spectacular coastline which includes Achill Island, the Nephin Mountains, Clew Bay, Croagh Patrick, Killary Harbour, Renvyle and Inishbofin.

Special trips to and from Inishturk and Achill Island can be arranged for groups.

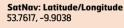
For group activities on the island please visit the website www.clareislandadventures.ie

Contact

Clare Island Ferry Roonagh Point, Louisburgh Co. Mayo, F28 W8P3 Tel: 098-23737, 086-851 5003 bookings@clareislandferry.com www.clareislandferry.com



Roonagh Quay is located on the R335, 8 km west of Louisburgh



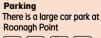
Opening Times

Regular daily services year round from Roonagh Quay to Clare Island. Times vary and are subject to weather conditions. Please telephone or see website for details



Admission Rates

Purchase your tickets online to avail of online discount or book your tickets at bookings@clareislandferry.com











GALWAY 2020 EUROPEAN CAPITAL OF CULTURE

See all the exciting events happening in Galway in 2020

Visit www.galway2020.ie











The Sheep & Wool Centre

Leenane, Co. Galway



Learn about the sheep and woollen industry



The Sheep & Wool Centre is a visitor attraction situated in the heart of Connemara on the breathtaking Killary Harbour. The Centres mission is to foster awareness of the traditional sheep and wool-craft industry in the west of Ireland.

The museums focus is on the history of sheep and wool handcrafts with daily

demonstrations in carding, spinning and weaving. Watch how sheep's fleece is made into varn and then woven into cloth.

A visit to the museum is by guided tour only and will answer all your woolly

and sheepish questions!

The Sheep and Wool Gift Shop stocks everything from handcrafted scarves from the Museum and knitting yarn, to woollens and souvenirs, with prices to suit most pockets. The café on-site, Bia Blas specializes in home cooked food and baking.

Contact



The Sheep and Wool Centre Leenane, Connemara Co. Galway, H91 P28K Tel: 095-42323 info@sheepandwoolcentre.com www.sheepandwoolcentre.com



Leenane lies on the N59, Connemara's coastal scenic route Museum located in village centre



SatNav: Latitude/Lonaitude 53.5971, -9.6937

Opening Times Mid Mar to Sept 09:30-18:00h Oct 09:30-17:30h Nov to Mid Mar Closed **Tour Times**

Mon to Fri, Mar to Oct 10:00/12:00/14:00/16:00h Sat & Sun (March closed) Apr/May & Oct/Nov 12:00/13:00/14:00h June/July/Aug 10:00/12:00/14:00/16:00h



Admission Rates Adult €7, Student/Senior €5 Child €3, Family €17

Information Gift shop, Café on-site



Parking Free parking





Killary Adventure Company

Leenane, Co. Galway



Outdoor activity centre



Killary Adventure Company is located on the shores of the Killary Fjord. Offering a huge range of Land and Water adventure activities suitable for those aged 8 and over, this is a fantastic way to experience Connemara.

Kayak and explore the waters of Killary Fjord, scale to the top of the Climbing Tower or High Ropes Course with fabulous

panoramic views of the surrounding mountains as your reward. For something truly unique take on the Turf Challenge!

Activities are really popular with adults, families, kids, individual travellers and

groups. For the kids check out our summer camps!

A Speed boat transfer to the Famine Walk operates in June/July & August with drop off/collection allowing you to walk the Famine trail.

Walk the Killary Coastal Park, a 2km looped walking trail, with food truck onsite.

Killary Adventure Company Leenane, Connemara Co. Galway, H91 PY61 Tel: 095-43411 adventure@killary.com www.killaryadventure.com



60 mins from Galway, 35 mins from Westport and 30 mins from Clifden

SatNav: Latitude/Longitude 53.5942 - 9.7675



Opening Times Activities start at 10:00 and 14:00h

Admission Rates

1/2 Day: Child €35, Adult €52 Full Day: Child €52, Adult €95



Group and family rates available Information

Located onsite: Killary Adventure Centre | Hostel Accommodation

The Killary Lodge | Nature Lodge The Misunderstood Heron | Food Truck



Coach and car parking available











Delphi Resort

Leenane, Co. Galway





Delphi Resort is a 4* Resort set in the heart of the Delphi valley near Leenane.

Delphi Resort comprises of a 4* Hotel, Spa & Yoga Studio, Restaurant, Bar and Café as well as a 220—bedded Hostel.

The on-site Adventure Centre provides a wide variety of outdoor activities including Kayaking, Zipline, Surfing, Cycling and many more.

Be Part of the Adventure!

Visiting

Contact

Delphi Resort Leenane, Connemara Co. Galway, H91 DP08 Tel: 095-42208 info@delphiresort.com www.delphiresort.com

SatNav: Latitude/Longitude 53.6219, -9.75434

Opening Times

Resort Open year round (except certain dates Dec & Jan). See website. Adventure Centre Daily 09:00—18:00h




Adult €27.50, Child (4–17 years) €20 Family (2+2) €85. Discounts available

Parking

Free car & coach parking

Blue Flag Beaches of Galway

Enjoy a day at the beach



Galway has an extensive coastline offering quality beaches and amazing views of the Atlantic Ocean. The miles of beaches available are great for swimming, walking, exploring rock pools, wind-surfing, kitesurfing and all sorts of beach fun.

The Blue Flag is an international award for beach excellence. It is presented to beaches, which have excellent water quality, which provide a range of services and visitor facilities,

and which fulfil other specified criteria including environmental management, litter control and education.

With Galway's extensive coastline you are certain to be never far from a great day out at the beach.

If you enjoy the great outdoors, there's no better place for a holiday. There's so much to see and do!

Visiting

Contact

For up-to-date listings of current Blue Flag Beaches please visit www.blueflagireland.org

SatNav: Latitude/Longitude Traught: 53.1707, -8.9862 Inverin: An Trá Mór /Inverin: 53.2342, -9.4391 Trá an Dóilin /Coral Beach: 53.2498, -9.6302 Cill Muirbhigh (Aran)/ Kilmurvy:

53.1291, -9.7644 Salthill: 53.2632, -9.0703 Silver Strand: 53.2514, -9.1269







Kylemore Abbey

and Victorian Walled Garden

Connemara, Co. Galway



Ideal destination for a day out

Originally built as a castle in 1867 and has been home to the Benedictine Nuns for the past 100 years. This Abbey and 1.000 acre Estate is steeped in history with tales of tragedy and romance, engineering initiatives, royal visits, spirituality and education.

Experience the Victorian atmosphere of the Abbey, Gothic Church and Head Gardener's House. Enjoy beautiful tree lined avenues, nature trails and lakeshore walks.

Explore the magical 6 acre Victorian Walled Garden where only Victorian varieties of flowers and vegetables are grown. Vegetables

and herbs from the garden are used in the café where traditional home cooked food is made to the recipes of the Benedictine nuns.

The Tea House by the Walled Garden is the perfect place to relax and enjoy the breathtaking views over the Connemara National Park. A great day out for all the family.





Contact Kylemore Abbey Kylemore, Connemara Co. Galway, H91 VR90 Tel: 095-52001 bookings@kvlemoreabbev.com www.kylemoreabbey.com



Location Just 1 hour from Galway City



SatNav: Latitude/Longitude 53.5618. -9.8880

Opening Times Estate: Jan & Feb 10:00–16:30h Mar 10:00-17:00h Apr to Jun 09:00–18:00h July & Aug 09:00–18:30h Sept & Oct 09:30–17:30h Nov & Dec 10:00-16:30h



Admission Rates Adult €15, Senior/ Student €10.50 Family with children aged >16 €30 with children aged 16-18 €40 Winter rates available from Nov

Information

Mitchell's Café and Garden Tea House Contemporary and traditional home cooking and baking Craft and Design Shop Crafts, gifts, handmade chocolates and Kylemore pottery



Free car parking with no time limits











Clifden

Clifden, Co. Galway



The perfect base to explore Connemara

Nestled between the Atlantic Ocean, 12 Ben Mountains and preserved boglands, lies the town of Clifden on the Coast of Connemara. Enjoy breathtaking mountain scenery and beautiful rugged coastline. Lots to do with championship golfing, horse-riding, adventure centres, walking, cycling, hill walking, beaches, fishing, scubadiving, painting, national parks, abbeys, castle ruins and over 5,000 years of living history. Regarded as the capital of Connemara, it is the ideal base for touring the region or engaging in an outdoor holiday.



The Sky Road Tour Justifiably famous for the views it affords, the Sky Road route takes you up among the hills overlooking Clifden Bay and its offshore islands, Inishturk and Turbot Island.



Contact Clifden Connemara Co. Galway www.discoverireland.ie

On the N59 from Galway



SatNav: Latitude/Longitude 53.4889, -10.0207



Information Great range of accommodation, restaurants, cafes and shopping



Parking On street parking available











Let the team at Glengowla Mines lead you on a journey of discovery of how lead and silver were mined from the roots of the Connemara Mountains in the 1800's. The constant dripping of water, the 'miners breath' and if you are brave enough—a moment of darkness will set the scene! Learn of the miners working conditions before the mines closed in 1865. Pan for gold at the gold panning station and keep any gems you find! Glengowla Museum has artifacts collected during the mines excavation & history on the area.

On the surface, the Powder Magazine, Blacksmith's Workshop and the Agent's Cottage have been restored and contain items rescued from the mine. A hand windlass

and a horse-gin have been constructed.

The mine is noted for it's rare and beautiful octahedral crystals of fluorite and quartz. Pitch pine timbers believed to be brought back to the west of Ireland by the emigrant coffin ships are still intact in the mine today.

Discount on presentation of this booklet. 10% off Adult Ticket to mines only in 2019. T&C apply.



GLENGOWLA MINES

Family Farm Experience



3

Oughterard

Contact Glengowla Mines Oughterard, Co. Galway, H91 PX22 Tel: 091-552 021

Mob: 087-252 9850 glengowlamines@eircom.net www.glengowlamines.ie

Location 3km west

3km west of Oughterard village (20 mins drive from Galway, 40 mins from Clifden)

SatNav: Latitude/Longitude 53.4184, -9.3744

Opening Times Mid Mar to Mid Nov 10:00–18:00h Last tour 17:00h

Admission Rates

Adult €11, Senior/Student €10.50 Child €5, Family €29 Cater for school tours and groups Additional charge applies for turf

Additional charge applies for to cutting and sheep dog herding demonstrations

Parking
Free Coach & Car Parking at the

Visitor Centre



Gift Shop







Glengowla is also a working farm where you can see Connemara ponies, meet Bob the sheep dog, pet the lambs and for advanced group bookings sheep dog herding demonstrations and turf cutting demonstrations are available.

Advanced bookings are required. Contact Keith 087-252 9850.





Aughnanure Castle

Oughterard, Co. Galway

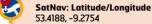
Aughnanure Castle lies in picturesque surroundings close to the shores of Lough Corrib. The castle is a particularly well-preserved example of an Irish tower house. Visitors will find the remains of a banqueting hall, a watch tower, an unusual double bawn, bastions and a dry harbour. Restricted access to castle grounds for visitors with disabilities.



Visiting

Contact

Aughnanure Castle Ougherard, Co. Galway, H91 PX20 Tel: 091–552 214 aughnanurecastle@opw.ie www.heritageireland.ie



Opening Times

Feb 27 to Oct 21 Daily 09:30–18:00h Oct 22 to Nov 04 Daily 09:30–17:00h Last admission 16:15h Nov 05 to Nov 15 Daily 09:30–16:00h Last admission 15:15h



Admission Rates

Adult €5, Senior/Group €4
Child/Student €3
Family €13



Car & coach parking

Ionad Cultúrtha an Phiarsaigh, Conamara

Ros Muc, Co. Galway

This state-of-the-art visitor centre celebrates the culture, and landscape of the Connemara Gaeltacht. The area's unique heritage attracted Patrick Pearse, leader of the 1916 Rising, to spend his summers here in the early 20th century. Visitors can explore the interactive exhibition, and then take a short stroll through the landscape, up to Pearse's original cottage, which he had built in 1909.



WILD ATLANTIC WAY

Visiting

Contact

Ionad Cultúrtha an Phiarsaigh, Conamara, Ros Muc, Co. Galway, H91 DW9A Tel: 091–574 292 tanphiarsaigh@opw.ie www.heritageireland.ie

SatNav: Latitude/Longitude 53,3863, -9,6200

Opening Times

Summer, Daily 09:30–18:00h Winter, Daily 09:30–16:00h

Admission Rates

Adult €5, Senior/Group €4 Child/Student €3 Family €13

Parking

Car & Coach parking available

Legend of The Claddagh Ring

Galway City

Legend Of The Claddagh Ring visitor centre is a family-friendly tourist attraction located in the heart of Galway city. Come along and watch The Authentic Claddagh Ring being made in the onsite cottage workshop. Learn about the origins of Galway's Iconic Claddagh



ring dating back over 300 years and find out how it is worn. Watch a short movie about the adventurous voyage of Richard Joyce—legendary creator of the Claddagh ring.

Visiting

Contact

Legend of the Claddagh Ring 26 Shop Street Galway, H91 E653 claddaghlegend@gmail.com www.claddaghlegend.com

SatNav: Latitude/Longitude 53.2725, -9.0534

Opening Times Open Year Round Daily Mon to Sat 09:00–18:00h Sun & B/Hols 11:00–18:00h

Admission Rate Free admission



Paid on-street parking within 5 minutes of the shop



Great Escape Rooms

Galway City

Can you beat the clock?



TripAdvisor Rated #1 FUN THING to do in Galway.

Are you looking for an engaging and exciting activity in Galway? Situated in the heart of the City Centre, Great Escape Rooms is the perfect activity for a rainy day that will appeal much

more than the usual bus tour or museum

Create memories you will treasure with your family and friends in an hour of excitement, challenge, fun, laughter and team work. Do you and your group have what it takes to beat the clock by solving the puzzles, finding the clues and uncovering the mysteries

that lie within the Escape Room?

Offering a selection of rooms to suit all levels, and if you're really looking for something different, why not try the new Virtual Reality Escape Games? Book Now!



Contact

Great Escape Rooms 27 Upper Abbeygate Street Galway City, H91 TN66 Tel: 091-536 979 info@greatescaperooms.ie www.greatescaperooms.ie

Location

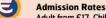
Follow signs to city centre Park close to Shop Street 30 second walk from Shop Street

SatNav: Latitude/Longitude 53.2739. -9.0534



Opening Times

Open 7 days a week. Times vary between 10:00h and 23:30h Pre-booking is recommended



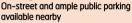
Adult from €17, Child/Student from €15. Large group discounts. Use Promo Code: ESCAPE5 for a €5 group discount (not applicable with other discounts)



Information

Suitable for all ages from 5 years (with adult guidance) and upwards Min. group size: 2 Parking











Galway Atlantaquaria

National Aquarium of Ireland

Salthill, Galway City



Ireland's native fish at Galway Atlantaguaria

Visit Galway Atlantaquaria, Ireland's largest native species aguarium at the heart of the Wild Atlantic Way. Located in Salthill beside the beautiful Galway Bay and the world famous 'Salthill Promenade'.

Galway Atlantaquaria is designed to show the diversity of marine species from all over Ireland and hosts 100s of marine species from Ireland's rivers, shores and

The Aquarium hosts two floors of exhibits that reflect the maritime history of Galway; highlights include a 60 foot Fin Whale skeleton, Bearna Log boat (dugout canoe) Red Deer Antlers and Uí Breasail (Hy Brasil) boat.



Featured animals include Native Irish sharks, Jellyfish, Conger eels, Clownfish, Bass and much more. With regular tours and interactive feeding times throughout the day a visit to the aquarium is an authentic, family friendly and educational experience. Galway Atlantaquaria is a fully accredited member of European Association of Zoos and Aquaria (EAZA).

Contact

Galway Atlantaquaria The Promenade, Salthill Galway City, H91 T2FD Tel: 091-585 100 info@nationalaquarium.ie www.nationalaquarium.ie



Located along the Salthill promenade overlooking Galway Bay

SatNav: Latitude/Longitude 53.2599, -9.0737



Opening Times Daily 10:00-17:00h Last admission 45 mins before

closina

Admission Rates Adult €13, Family (2+2) €35 Senior €9.50, Student €10 Child €8.50, extra child €4.50 Child (U2) Free. Rates are subject to change. Group Rates also available Admission fee includes all day entry Get your hand stamp



Information Ground & Co Café, The Lighthouse Gift shop and Papa Rich Restaurant all on-site

Parking Free car parking







Trad on the Prom

Salthill, Galway





Ireland's Number 1 Music, Song & **Dance Experience**

Performers who have captivated audiences in extraordinary and groundbreaking productions such as 'Riverdance', 'The Chieftains' and 'Lord of the Dance' have gathered together on ONE STAGE to present an unforgettable entertainment experience. It's a truly remarkable experience suitable for all ages and nationalities.



Music: Trad on the Prom showcases the amazing talents of legendary musician Máirín Fahy, featured soloist with Riverdance. Máirín is joined on stage by Gerard Fahy (musical director and composer of 'Lord of the Dance') on the uilleann pipes, whistles and bouzouki, multi-instrumentalist Yvonne Fahy on accordion and bodhrán, producer and

host Chris Kelly on guitar and concertina supremo Padraiq Rynne together with the exceptionally gifted keyboard player Colm Henry.

Dance: The show features a stunning line-up of well renowned and World champion Irish dancers including Claire Greaney (Six-time World Champion), Fergal and Cathal Keaney (lead Lord of the Dance), Colm Conneely, Anne Marie Keaney, Aoife NíShé together with Ronan O'Connell and Dara Kelly (winners of An Ríl Deal 2017).

Song: Singers include Eurovision star Marc Roberts, Multi- AIMS winner Sean Costello and The Chieftains vocalist Yvonne McMahon, Don Stiffe and Michelle Lally.



Celebrating 16 years and ranked by TripAdvisor as the number 1 attraction in Galway for the last twelve years, Trad on the Prom is dubbed "Sheer Brilliance" by the Irish Times and epitomises the very best of Traditional Irish Culture. Don't miss it!

Simply the Best Irish Show of the Year



Contact

Trad on the Prom Leisureland Theatre Salthill, Galway, H91 KT3V Tel: 091-582 860 bookings@tradontheprom.com www.tradontheprom.com



The Promenade, Salthill, overlooking Galway Bay, just 2km from Galway city centre



SatNav: Latitude/Longitude

53,2592, -9,0823





Parking

















"The music and dancing was incredible. If you get the chance you have to go!"

"Excellent show with amazingly talented musicians and dancers

Book online at www.tradontheprom.com



Aran Island Ferries

Connemara, Co. Galway

WILD ATLANTIC WAY

Passenger Ferry to the Aran Islands

Offering an escape to a traditional Irish culture, Aran Island Ferries sail year-round to the Aran Islands from Ros a' Mhíl port in Connemara, along the Wild Atlantic Way.

Ireland's largest domestic ferry company is owned and operated by the O'Brien family, who began trading turf to the Aran Islands in the 1800s and now carry passengers on four state-of-the-art vessels with a capacity of up to 297.

Passengers can enjoy bar service and refreshments onboard their 40 minute journey (average sailing time), while admiring the rugged landscape and views of Galway Bay.



Parking is available at the pier or passengers can take a shuttle bus departing daily from Galway city.

Dating back some 350 million years, the Aran Islands offer visitors a glimpse into a way of life, distinct from mainland Ireland.

Get a 10% discount when booking a return journey online.

Visiting



Aran Island Ferries Ros A' Mhll Pier, Connemara Co. Galway, H91 FXA6 City Office located at 37–39 Forster Street Galway City, H91 FXA6 Tel: 091–568 903 info@aranislandferries.com www.aranislandferries.com

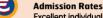


Ferry is located at Ros A' Mhil Pier 38km from Galway. City Office is on Forster Street in Galway City Centre

SatNav: Latitude/Longitude Ros A' Mhíl Pier: 53.2655, -9.5592 Forster Street: 53.2753, -9.0463

Sailing Times

Daily sailings all year round Office open 08:30–17:30h Please contact office for sailing times



Excellent individual, family, group rates and online discounts available



Tea / Coffee / Bar Facilities onboard

Parking

Parking available at port







Aran Islands

Co. Galway

The Islands of Saints and Scholars

Located just off Galway Bay. A real Irish experience awaits, where the locals speak Irish as well as English in a stunning setting of Celtic churches, forts and monuments of historical significance including the

World Heritage site

Dun Aonghasa which is set on a dramatic 300 ft cliff edge. Inis Mór is the largest of the islands and home to Dun Aonghasa. Inis Meain & Inis Oirr Islands also offer an unspoilt experience of traditional Irish culture, each with their own distinct atmosphere and character. The



best way to see the islands is on foot or by bicycle. Bike hire is available on the islands. Horse riding and carriage tours also available. The pace of life is slow and a profound sense of peace accompanies you through the narrow winding roads and grassy lanes to pristine beaches and craggy shores.

Visiting

Contact Aran Islands Galway Bay Co. Galway

www.aranislands.ie

Location

an Islands

Aran Islands are off the west coast of Ireland Rossaveel H91 W9K1 Inverin H91 DC80

SatNav: Latitude/Longitude Aran Islands 53.1121, -9.6701

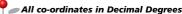
Rossaveel 53.2663, -9.5603 Inverin 53.2322, -9.4695

Information

Access to the Islands is by ferry from Rossaveal or Doolin, and by air from Inverin in Connemara. A range of accommodation, restaurants, pubs and shops are available on the islands







Portumna Castle & Gardens

Portumna, Co. Galway 11-12-5

An impressive semi-fortified house

Portumna Castle and Demesne occupy a magnificent location on the shores of Lough Derg on the River Shannon. Although autted by fire in 1826, the Castle is still an imposing example of Irish architecture in the early 17th Century. The imposing façade of the castle faces north and is approached

by a long avenue and formal gardens. The ground floor of the castle is open to the public and houses an exhibition on the history and restoration of the building. A virtual reality DVD presentation adds to the exhibition by bringing the story to life.





Contact

Portumna Castle & Gardens Portumna, Co. Galway, H53 YK27 Tel: 090-947 1658 portumnacastle@opw.ie . www.heritageireland.ie



Portumna town—adjacent to lake, the River Shannon and Portumna Forest Park.



SatNav: Latitude/Longitude 53.0929, -8.2185

Opening Times Mar 26 to Sept 30 Daily 09:30-18:00h Oct 01 to Nov 04 Daily 09:30-17:00h Groups on Wed & Thurs by prior booking. Last admission 45 mins before closing



Admission Rates

Adult €5, Senior/Group €4 Child/Student €3, Family €13



Car & coach parking close to site





Athenry Castle

Athenry, Co. Galway

Original 13th Century Battlements

Athenry—the most notable medieval walled town surviving in Ireland, owing its foundation to Meiler de Bermingham who built his castle there c 1250 The castle consists of a three storey tower with parts of the original enclosure wall still surviving today. The only original entrance was at first floor level and would have been reached by an external wooden stairs similar to the present reconstruction. This gave direct access to the hall, the official and ceremonial reception room of the castle, where the Lord received his quests. Today visitors to the castle can visit the audio-visual room and enjoy an exhibition with guided tours available on request.



Access to ground floor of castle for visitors with disabilities. Leaflet/Guide Book available in French & German.



Contact

Athenry Castle Athenry, Co. Galway, H91 PX20 Tel: 091-844 797 athenrycastle@opw.ie

www.heritageireland.ie

In the centre of Athenry town (Heritage Town)

SatNav: Latitude/Longitude 53.3001. -8.7446



Mar 26 to Sept 30 Daily 09:30-18:00h Oct 01 to Nov 04 Daily 09:30-17:00h

Last admission 45 mins before



Adult €5, Senior/Group €4 Child/Student €3 Family €13



Car & coach parking available close to site







Burren Nature Sanctuary & Café

Kinvara, Co. Galway

Welcome to the magic!

Experience the magic of the Burren, on the Wild Atlantic Way, just outside Kinvara 'the most beautiful village in Ireland'. From the Disappearing Lake to the Fairy Woodland and friendly farm pets, a visit to the Burren Nature Sanctuary leaves you uplifted, inspired and recharged.

Learn about the unique biodiversity of the Burren along the interpretive trail (Free 10 stop audio tour). Visit the Botany dome, the Orchid meadow, the shattered Limestone Pavement, meet and feed friendly farm pets or even pre-book a walk with



Emilia the Juliana pig! Watch the 15-minute 'Introduction to the Burren' Movie and relax in the award-winning Sanctuary café. Browse local crafts in the AVOCA gift shop. Indoor and outdoor play facilities.

Burren Nature Sanctuary & Café Cloonasee, Kinvara Co. Galway, H91 PTK7 Tel: 091-637 444 hello@burrennaturesanctuary.ie www.burrennaturesanctuarv.ie

1km from Kinvara. 10mins walk Regular Buses Galway-Kinvara



SatNav: Latitude/Longitude 53.1298, -8.9280

Opening Times

Feb to Mar: Wed to Sun 10:00-18:00h Apr to Aug: Daily 10:00–18:00h Sep to Dec: Wed to Sun 10:00-18:00h



Admission Rates

Adult €8, Senior €6 Child (U4) €6, Child (4yrs+) €11 Family (2+3) €37



Burren Walk, Adventure Playground Burren Movie, Free 10 stop audio guide, Avoca Gift Shop, Café Groups welcome



Parking

Free on-site parking for cars and











OPW

BUY AN OPW HERITAGE CARD & EXPLORE IRELAND'S **WONDERFUL HERITAGE**



Unlimited access for up to one year

€40

€30

€10

€90

Adult

Senior

Child/Student

Family

Heritage Cards can be purchased at participating heritage sites

by phone: 01-647 6592 / Lo Call 1850-600 601

Find us on Facebook



Full details: www.heritageireland.ie



Saint Mary's Cathedral

Bridge Street, Limerick City

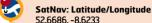
Standing on King's Island, overlooking the River Shannon, Saint Mary's Cathedral is the oldest building in Limerick. The cathedral is open daily and is still used today for its original purpose, as a place of worship and prayer. The cathedral offers a rich experience of treasures and Light of Life signs will guide you round and offer information about what you see. No trip to the city is complete without visiting this historic building.



Visiting

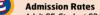
Contact

Saint Mary's Cathedral Bridge Street, Limerick City, V94 E068 Tel: 061-310 293 info@saintmaryscathedral.ie www.SaintMarysCathedral.ie



Opening Times

Open Daily Mon to Fri 09:00–17:00h Sat 09:00–16:00h Sun 12:30–16:00h Last admission 30 mins before closing



Adult €5, Student €3.50 Child (0–10yrs) Free

Parking

On-site $\hat{\xi}$ some street parking Public car parks near by

Stonehall Wildlife Park

Kilcornan, Co. Limerick

Stonehall hosts a wide variety of rare & domestic animals, from Llamas, Alpacas, Ostriches, Emus, Rheas and a large variety of Parrots & Birds of Prey.

Enjoy the nature trail walk.

Caters for all weather conditions. Visit the indoor pets corner, bring your picnic and enjoy the indoor play area where there are a variety of go-karts and bouncy castles for the children.



Visiting

Contact

Stonehall Wildlife Park Curraghchase, Kilcornan Co. Limerick, V94 D7E8 Tel: 061-393 940 info@stonehallvisitorfarm.ie www.stonehallwildlifepark.ie

SatNav: Latitude/Longitude 52.6080. -8.8680

Opening Times

April, May, June, Sept, Oct Sat & Sun 11:00–18:00h July & Aug. Open 7 days a week Mon to Sat 11:00–18:00h Sun 11:00–18:00h Nov to Mar closed Open Dec for Santa's Grotto

Admission Rates

Adult €9, Child €9, Family rate available Separate rate for Santa's Grotto

Parking

Parking facilities for coaches & cars

Foynes Flying Boat & Maritime Museum

Foynes, Co. Limerick

Discover the era of transatlantic passenger flights, the invention of Irish Coffee, and the maritime history of the River Shannon. Home to the world's only full-size replica of a B314 flying boat. New Maureen O'Hara Exhibition preserves the



memory of this famous movie star. Her husband Charles Blair flew boats into Foynes from 1942 to 1945. Enjoy lunch or afternoon tea in nostalgic 1940s style in O'Regan's restaurant.

Visiting

Contact

Foynes Flying Boat & Maritime Museum Foynes, Co. Limerick, V94 T6C1 Tel: 069-65416 info@flyingboatmuseum.com www.flyingboatmuseum.com

SatNav: Latitude/Longitude 52.6115, -9.1097

Opening Times

Mid-Mar to Mid-Nov 09:30—17:00h June, July & Aug 09:30—18:00h Open Daily on above dates Last entry 1 hour before closing

Admission Rates

Adult €12, Child €6 (Under 5 free) Family(2+4) €30, Senior/Student €10 Group Rates Available

Information

Visit the New Irish Coffee Lounge 1940s style Restaurant (O'Regan's) Gift shop carrying an exciting range of unique giftware



Great walking trails to explore the West of Ireland



Ards Forest Park – Heritage Trail

Creeslough, Co. Donegal. Sat Nav 55.1457, -7.9286

Moderate 5km walking trail between Creeslough and Dunfanaghy. See four ring forts together with a mass rock and a holy well. One of nine trails in Ards Forest Park.

www.coillte.ie



Benbulben Looped Walk

Gortarowey, Co. Sligo. Sat Nav 54.3587, -8.5070

Easy 5.5km walking trail suitable for all ages. Walk the forest road for panoramic views of Ben Bulben table top mountain and Sligo and Donegal bays. Great for families.

www.sligowalks.ie



Bothar na Naomh

Cloone, Co. Leitrim. Sat Nav 53.9467, -7.7889

Easy 3.75km walking trail starting and finishing in the village of Cloone. Ideal for families. Quiet rural landscape and regenerated cutaway bog.

www.irishtrails.ie



Ballyconnell – Canal Loop

Ballyconnell, Co. Cavan. Sat Nav 54.1169. -7.5806

Easy to moderate 6km walking trail starting and finishing in Ballyconnell Bridge car park. Follow sandy roads, woodland tracks and riverbank paths.

www.irishtrails.ie



Erris Head Loop

Belmullet, Co. Mayo. Sat Nav 54.2892. -9.9884

Easy 5km walking trail, starting at the car park at Erris Head. Offering spectacular views of this unspoilt and untouched part of Ireland.

www.errisbeo.ie www.irishtrails.ie



Enjoy some of Ireland's best mountain walking routes and hiking trails. Below are listed just some of the many routes that are available in the West of Ireland, just waiting to be explored.



Bothy Loop

Letterkeen Woods, Co. Mayo. Sat Nav 53.9981, -9.5726

Moderate 6km walking trail at the junction of two long-distance trails – the Bangor Trail and the Western Way. The trail follows the riverbank, tracks and forest roads in the lowlands of the Nephin Mountains.

www.irishtrails.ie



Pigeon Hole Loop

Cong, Co. Mayo. F31 Y681 Sat Nav 53.5408, -9.2870

Easy 4.7km trail starting opposite the Tourist Office in Cong and crossing the Cong river before passing several caves including Pigeon Hole Cave.

www.irishtrails.ie



Letterfrack Poetry Trail

Letterfrack, Co. Galway. H91 K2Y1 Sat Nav 53.5544, -9.9481

Easy/moderate 1.5km walking trail takes you from plaque to plaque around Letterfrack village. Each plaque contains a poem.

www.irishtrails.ie



New Village Walk

Oughterard, Co. Galway. Sat Nav 53.4391. -9.3401

Moderate 5km walking trail following the forest road through forest plantations of spruce and pine to Glann road. Amazing views of Lough Corrib.

www.coillte.ie

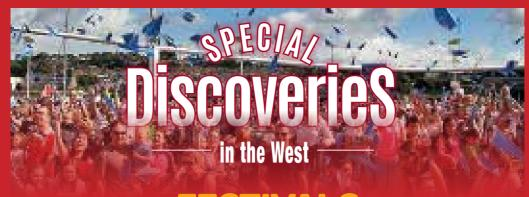


Monivea

Monivea, Co. Galway. Sat Nav 53.3772, -8.6894

Moderate 1.5km walking trail through woodland on what was once the Ffrench estate. Pass the Ffrench family Mausoleum constructed in 1900 and a well preserved ice house.

www.coillte.ie



FESTIVALS

Looking for laughs, music, food, and entertainment? Look no further than Ireland's West with an array of festivals to choose from.



The 9th Mayo International Choral Festival 20th–24th May 2020

Choral Festival taking place across Castlebar's region in various locations and venues. Highlights for visitors include tours of Mayo, local choirs, local performances, the Song-way Choral Trail and the Saturday evening Gala Concert.

www.mayochoral.com



Eyre Square Brass Band Concerts

Each Saturday Afternoon, June & July

Find a sunny spot and soak up the atmosphere as the St. Patrick's Brass Band from Galway & their guests perform open-air concerts for all to enjoy!

www.galwaytourism.ie



Sea Sessions Surf & Music Festival

19th-21st Jun 2020

With Irish & International music acts, surfing, skating, yoga, beach sports and of course a beach party, this festival takes place in Bundoran, Co. Donegal and has something for everyone!

www.seasessions.com



Ballina Salmon Festival

07th-13th July 2020

In its 55th year this is one of the West of Irelands longest running events. The festival celebrates life on the Wild Atlantic Way and has dedicated one third of its programme solely to children.

www.ballinasalmonfestival.ie



Galway International Arts Festival

13th-26th July 2020

An international festival celebrating theatre, dance, opera, visual arts, comedy and much more. Named by The Guardian as being one of the Top 5 Summer Festivals in Europe.

www.qiaf.ie



A–Z Index

Ref Attraction See page	ge
3 Achill Island	19
45 Aran Island Ferries	32
46 Aran Islands	32
1 Arigna Mining Experience	12
48 Athenry Castle	33
39 Aughnanure Castle	29
Blue Flag Beaches of Donegal	8
Blue Flag Beaches of Galway	26
Blue Flag Beaches of Mayo & Sligo	17
15 Boyle Abbey	13
49 Burren Nature Sanctuary	34
Carrowmore Megalithic Cemetery	11
2) The Cathedral of Saint Patrick and Saint Felim	16
24 Céide Fields	19
32 Clare Island Ferry—O'Grady's	23
37 Clifden	27
① Corlea Trackway Visitor Centre	15
35 Delphi Resort	26
Donegal Castle	9
Drumcliffe Church & W.B. Yeats Grave	11
20 Drumlane Abbey & Round Tower	16
B Eagles Flying	12
23 The Father Peyton Centre	18
1 Fanad Lighthouse	7
Fenagh Visitor Centre	10
52 Foynes Flying Boat & Maritime Museum	35
43 Galway Atlantaquaria	30
4 Glebe House & Gallery	9
7 Glencar Waterfall	10
38 Glengowla Mines	
& Working Farm Experience	28

Ref Attraction So	ee page
2 Glenveagh National Park	7
	30
② Inishturk Island	20
40 Ionad Cultúrtha an Phiarsaigh, Conamara	29
22 The Jackie Clarke Collection	18
3 Jeremiah Higgins	23
34 Killary Adventure Company	25
30 Kylemore Abbey	27
4 Legend of The Claddagh Ring	29
16 Lough Key Forest & Activity Park	13
13 The National Famine Museum	
Strokestown Park	15
30 National Museum of Ireland	22
Newmills Corn & Flax Mills	9
O'Malley Ferries Clare Island	
and Inishturk Island	20
Parke's Castle	10
49 Portumna Castle & Gardens	33
50 Saint Mary's Cathedral	35
3 Slieve League Cliffs	8
Sligo Abbey	11
Special Discoveries	24/27
—Great Walking Trails	36/37
Special Discoveries—Festivals	38
5) Stonehall Wildlife Park	35
3 The Sheep & Wool Centre	25
Trad on the Prom	31
28 Westport Cruises	21
29 Westport House	21
7 Zipit Forest Adventures	14
Ireland's West Map of Attractions	4/5



CLICK &

COLLECT







25 MAINGUARD ST. GALWAY © 091 562 310 2 GRAFTON ST. DUBLIN 2 © 01 607 4018

SHOP

ONLINE

⑤ FB.COM/CLADDAGHJEWELLERS № SHOP@THECLADDAGH.COM

WWW.THECLADDAGH.COM

LEGEND of the CLADDAGH RING

VISITOR CENTRE GALWAY



Learn about the origins of Galway's iconic Claddagh ring which dates back over 300 years. Come and see where the Authentic Claddagh Ring is made.

26 SHOP STREET, GALWAY.