

DISCOVERIRELAND.IE

Your Daily Adventure.com

an Amazing Holiday Break at a




Take our 2-minute online feedback survey, and you could win this fantastic prize.

This Daily Adventure guide provides you with lots of great ideas on things to do, see and enjoy during your Ireland holiday. We encourage and welcome reader feedback and, therefore, if you take our 2-minute **online survey** you will have a chance of winning a wonderful Lighthouse Holiday Break for up to 5 people sharing at a choice of locations around Ireland.

Take the Survey and Win

Our feedback survey will take you no more than 2 minutes to complete, and you can do so online via www.YourDailyAdventure.com/enter, OR you can scan the QR code above.

You must complete the online survey no later than Friday, October 9, 2020.



The Prize

A Stay at an Amazing Irish Lighthouse

Great Lighthouses of Ireland features 14 amazing lighthouses perched high in dramatic locations around Ireland's stunning coastline. They are wonderful to visit, and visitors can also stay at eight of these lighthouses.


See www.GreatLighthouses.com.

The lucky winner, selected from those completing our survey, will get to enjoy an exhilarating 3-night stay, for up to 5 people sharing, at their choice of lighthouse locations. The prize break must be availed of within 12 months of winning.





Great Lighthouse of Ireland







10 posters to be won

Every entry will be entered in a draw to win one of 10 fabulous posters by award-winning author and illustrator, Roger O'Reilly. The collection of almost 90 lighthouses of Ireland is available on www.IrelandPosters.ie As shown here the posters capture the uniqueness of each lighthouse setting. They are great for framing and bring wild and natural Ireland into any room where they hang.

Winners of the posters will also be selected on Friday, October 16, and they can select which lighthouse poster they wish to receive as their prize from IrelandPosters.ie.

Terms and Conditions

 You must be aged 18 or over to participate.

HIN

- The survey must be completed online no later than Friday, October 9, 2020.
- The survey may only be completed once. Entering more than once will disqualify from the opportunity to win the prize.
- One lucky winner will be selected from the survey returns and will be selected on Friday, October 16, 2020.
- The '3-night Lighthouse Holiday Break' must be availed of within 12 months of winning the prize (dates subject to availability at the selected lighthouse).





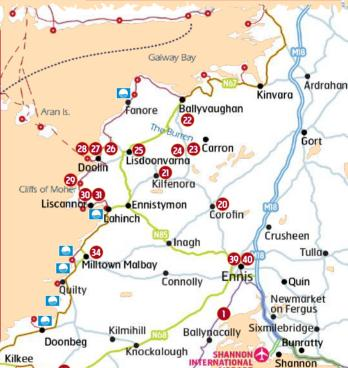
Welcome to Ireland's Shannon Region



Contents

<u> </u>	
Ref Attraction	See page
The Shannon Estuary Way	7
2 Shannon Ferry	7
3 Tullamore D.E.W. Visitor Centre	9
45 The Great Outdoors	9
6 Birr Castle Gardens & Science Centre	10
Birr Heritage Town	11
8 Roscrea Heritage Centre	11
Holycross Abbey	11
Nenagh	12
🕕 John Hanly & Co. Ltd	13
Lorrha Monastic Village	13
13 Mountshannon	15
O'Briensbridge Village	15
(B) Lough Derg Blueway	16
🔞 Ballina Killaloe	16
Visit East Clare	17
Discover Lough Derg	18/19
Portumna	20
② Clare Heritage & Genealogy Centre	20

Shannon Ferry Ltd. 2 A gateway between the west and south west. No reservations required June to August Depart Killimer Tarbert Mon. thru Sat 07:00 07:30 Sun. 09:00 09:30 Departures every hour Last Departure 21:00 21:30 October to March Depart Killimer Tarbert Mon. thru Sat 07:00 07:30 09:30 Departures every hour Last Departure 19:00 19:30 Additional Sailings (2nd Ferry) July to August Depart Tarbert Mon thru Sun. 09:30 11.00 Departures every hour Last Departure 17:30 18:00 April/May/September Depart Killimer Tarbert Mon thru Sat 07:00 07:30 09:00 09:30 Departures every hour Last Departure 20:00 20:30



Rockchapel

Croom

NZO

Bruree

Rath Luirc Charleville

Liscarrol

Buttevant



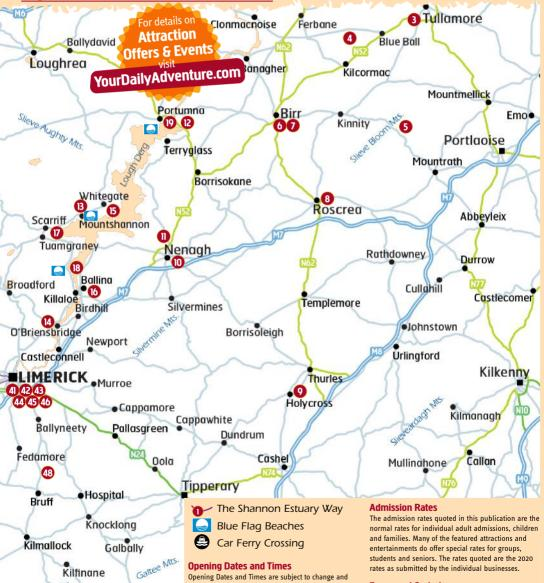
Castleisland

Blennerville



Ref Attraction	See page
2) The Burren Centre	21
Aillwee Cave & Birds of Prey Educational Centre	22/23
2 Poulnabrone Dolmen	24
24 Caherconnell Fort	24
3 Burren Smokehouse	25
0 Doolin Cave	25
2 Doolin2Aran Ferries	26
28 Doolin Ferry Co—Bill O'Brien's	26
Cliffs of Moher Visitor Experience	27
👀 The Rock Shop	28
 Moher Hill Open Farm 	28
① Dolphinwatch	29
13 Loop Head Lighthouse	29
Miltown Malbay	30
35 Scattery Island Centre	31
36 Vandeleur Walled Garden & Woodland Bistro	31
37 Dolphin Discovery	32
38 West Coast Aqua Park	32

recycle when f	inisnea
Ref Attraction See	page
39 Clare Museum	33
40 Ennis Friary	33
4 Saint Mary's Cathedral	35
42 King's Island	36
43 The Hunt Museum	36
The People's Museum of Limerick	37
45 Limerick City Gallery of Art	37
46 Milk Market Limerick	38
47 Stonehall Wildlife Park	38
48 Lough Gur Heritage Centre & Lakeshore Parklands	39
Desmond Castle Newcastle West	39
Adare Heritage Centre	40
Foynes Heritage Town	40
Foynes Flying Boat & Maritime Museum	41
Special Discoveries—Festivals 4	2/43
Special Discoveries—Blue Flag Beaches 4	4/45
Special Discoveries—Fantastic Family Fun	46
A–Z Index	47



Opening Dates and Times

pre-booking is normally required.

Opening Dates and Times are subject to change and

may vary throughout the seasons and by day of week Establishments indicating 'open year-round' may still

close, for instance, on Christmas Day. We recommend

you verify dates and times directly with each featured

establishment, particularly if travelling distances.

Entertainments operate subject to demand and

Kilfinane

Kildorrey

Mitchelstown

students and seniors. The rates quoted are the 2020

rates as submitted by the individual businesses.

Every care has been taken in the compilation of this

guide to ensure its accuracy and compliance with the

consumer protection laws of Ireland. Glance Promotions

cannot accept responsibility for errors or omissions, but

where such are brought to our attention future editions

Errors and Omissions

will be amended accordingly.

Aside from the great river itself, the Shannon Region is perhaps best-known as being home to the Burren and the Cliffs of Moher— one of Ireland's top scenic visitor attractions. But, extending as it does from the Lakelands right in the centre of Ireland to the Atlantic Ocean, the Shannon Region is home to many other wonders.

Cead Mile Failte

a Hundred Thousand Welcomes – to Ireland's Shannon Region!

Situated on the mighty Atlantic Ocean, the Shannon Region is renowned for its great beauty, activity and history and for its wealth of great visitor attractions and entertainments.

This free publication aims to enhance your visitor experience.

Plenty of choice

Variety is the essence of a good holiday and Ireland's Shannon Region certainly provides a wide range of attractions and visitor experiences from show caves to visitor farms, dolphin watching and boat trips, historic houses and museums, castles and monastic sites, through to a wealth of water based and outdoor activities.

Detailed information is included on each attraction and visitor experience including eircodes and sat nav co-ordinates, opening times and admission rates.

Enjoy!

Finally, we do hope that you take the time to explore the rich heritage and delights of the Shannon Region and that your 'Daily Adventure' is a rewarding and enjoyable one.

Guides for other regions in Ireland are widely available.

We would welcome your feedback on the guide to info@glancepromotions.ie







This brand is a trademark of Fáilte Ireland and is used in this publications with their permission.



Published by



Publisher, John Rice.
Published by Glance Promotions,
Tipperary, Ireland.
Tel: 061-338588,
info@glancepromotions.ie
www.glancepromotions.ie

Design: OpticNerve.ie



First European Member of



The International Association of Visitor Information Providers

Available from

Failte Ireland

National Tourism Development Authority

Tourist Information Offices





The Shannon Estuary Way

Clare & Limerick

Shannon Estuary... The Story



The Shannon Estuary is a spectacular and unspoilt estuary located just off the Wild Atlantic Way. This area of remarkable natural beauty is where Ireland's longest river—the mighty Shannon flows into the azure water of the Atlantic Ocean. Along the Shannon Estuary drive, you will find delightful towns, pretty villages and world famous shore fishing sites. The Shannon Estuary drive is a

looped route of approximately 207km and incorporates the following locations: Bunratty, Ennis, Clarecastle, Ballynacally, Killadysert, Labasheeda, Killimer, Tarbert, Foynes, Askeaton, Kilcornan and Limerick City. Shannon Ferry connects the region with a short crossing from Killimer to Tarbert. While crossing, keep an eye out for the bottlenose dolphins that live in the waters of the estuary.

Visiting



Contact

The Shannon Estuary Way Clare & Limerick www.clare.ie www.limerick.ie



The Shannon Estuary is a large tidal estuary on the west coast of Ireland where Ireland's longest river—the Shannon joins the Atlantic Ocean

Information

The Shannon Estuary Way covers the counties of Clare & Limerick which offer a wide variety of accommodation, visitor attractions and services along the route. Further information is available from the regions tourist of



Shannon Ferry

Killimer, Kilrush, Co. Clare

Bridging the best of Ireland's West



From early morning as the mist descends the Shannon Estuary, to the Wild Atlantic Sea, to the setting of the sun in the late of the evening, ShannonFerry will

take you and your vehicle on this memorable 20 minute journey across the estuary linking the iconic tourist destinations of the Banner County of Clare to the Kingdom of Kerry.

This is a lovely experience for visitors who would like a short break on their journey to relax as they sail across the majestic Shannon Estuary. As the only vehicle ferry trip on the main spine of the Wild Atlantic Way, this invigorating journey allows you experience the rugged nature of land and sea as you breathe in the fresh salty sea air that encapsulates Ireland's Wild Atlantic Way.

Contact

Contact ShannonFerry Group

Killimer, Kilrush, Co. Clare, V15 FK09 Tel: 065–905 3124 enquiries@shannonferries.com

www.shannonferries.com

Location

Killimer: 11 km off the N68 (between Ennis and Kilrush)—take R485 and R486. From the Burren & Cliffs of Moher, take the N67 to Killimer

SatNav: Latitude/Longitude 52.61503, -9.38081 Killimer 52.5873, -9.3599 Tarbert

Ferry Times

Operates all year round, except Christmas Day. Ferry leaves Killimer every hour on the hour (07:00— 19:00h) and Tarbert every hour on the half hour (07:30—19:30h) Half hourly sailings during high season months until 21:00h from Killimer and 21:30h from Tarbert

Admission Rates

Car single €20, return €30 (including passengers). Discounts available online @ shannonferries.com

Information

Visitor centre open 09:00-19:00h

Parking

Coach and car parking available











WILD ATLANTIC WAY







Tullamore D.E.W. Visitor Centre

Tullamore. Co. Offalv

Home of Tullamore D.E.W. Irish Whiskey



For whiskey explorers eager to learn about the history and craft of Tullamore D.E.W. Irish Whiskey, a visit to the home of the brand is a must. This unique visitor experience is set in Tullamore D.E.W.'s original 19th century bonded

warehouse on the banks of the grand canal in the town of Tullamore, Co. Offaly. Choose from one of three whiskey journeys and get up close and personal with the history and heritage of Ireland's original

triple blend. You'll be personally welcomed and quided by a whiskey expert from beginning to end; starting with the birth of a blend and finishing with your very own triple tasting.

Book your tour @ www.tullamoredew.com

/isiting



Tullamore D.E.W. Visitor Centre Bury Quay, Tullamore Co. Offaly, R35 Y5VO Tel: 057-932 5015 info@tullamoredew.com www.tullamoredew.com

Tullamore is 1hr from Dublin and Galway, just off Exit 5 on the M6

SatNav: Latitude/Longitude 53.2777. -7.4932

Opening Times

Tours run Mon to Sat from 10:00h Sundays and B/Holidays from 11:30h Last admission 17:00h

Admission Rates

2020: Curious Taster's Journey €17 Whiskey Wise Masterclass €29 Ultimate Distillery Experience €90 (by appointment only)

Information

Fully licensed whiskey bar, restaurant and gift shop. Guided Tours available

Public parking available







The Great Outdoors

Co. Offalv

Parklands and Mountains

Lough Boora Discovery Park

A unique natural attraction, this park's boglands are now a habitat for a wide range of flora and fauna including over 130 species of bird. There are many walks to be enjoyed including Mesolithic Walk, Boora Lake Walk and the Sculpture Walk. 'Sculpture in the Parklands'—a collection of 15 outdoor sculptures is also on display here and worth a visit.

Slieve Bloom Mountains

The rolling hills of the Slieve Bloom Mountains are a land of forests and blanket bog rich in archaeology, history, tradition and culture. Enjoy one of the many day treks, eco walks and looped walks. Stop off points along the marked walks include waterfalls, ring forts, eskers and much more. Maps are available from local tourist information offices/points. Some are available by download from the website.



isiting

Lough Boora Discovery Park www.loughboorg.com Slieve Bloom Mountains

www.slievebloom.ie

Location

Lough Boora Parklands

Eircode R35 DA50: On the R357 between the villages of Cloghan and the Blueball

Slieve Bloom Mountains

Trailheads of walks are located at various points around the mountain See website for details

SatNav: Latitude/Longitude Lough Boora 53.2336, -7.7201 Slieve Bloom 53.0744, -7.6123

Parking Lough Boora Discovery Park: parking available on-site Slieve Bloom Mountains: parking available at trailheads









Birr Castle Gardens & Science Centre

Birr. Co. Offalv







Celebrating 400 years... 1620-2020



Ireland's Tallest Treehouse and Award Winning Gardens

See the world in 120 acres. Meander through beautifully landscaped and natural paths, boasting a worldwide plant collection.

surrounded by the romantic Hornbeam Cloister walk, with plants exclusive to the Demesne and the world's tallest box hedges.

The Treehouse Adventure Area features Ireland's tallest treehouse, sand pit, covered picnic area, play zones from toddlers up. New upgrades in 2019

World Famous 'Great Telescope'

Discover the largest telescope in the World for over 70 years, created by the 3rd Earl of Rosse in the 1840's on the Castle grounds.

Ireland's Historic **Science Centre**

A welcome video and

hologram introduces you to the earlier Earls and Countesses of Rosse. Explore the seven galleries of astronomy, engineering and photography.

'In the heart of Ireland, a park that has won Guinness Records, a green jewel of world renown

Eliana Ferioli—The Great Gardens of Europe



Visiting

Birr Castle Gardens & Science Centre Birr, Co. Offaly, R42 VO27 Tel: 057-912 0336 reception@birrcastle.com www.birrcastle.com

Location

Located in the heritage town of Birr and within a short drive of many places of interest such as the monastery at Clonmacnoise, Tullamore Dew Visitor Centre and The Shannon River in Athlone

SatNav: Latitude/Longitude 53.0967, -7.9143

Opening Times

Jan to Mar, 09:00-16:00h Mid March to Oct, 09:00-18:00h Nov to Dec, 09:00-16:00h

Admission Rates

Adult €9.50, Child (5-16vrs) €5 U4 Free. Family (2+2) €26 General admission tickets are available to purchase on line Castle Tours: €20 (over 12 only) seasonal, pre booking is required

Information

Courtyard café opens Mar to Dec Gift Shop

Parking

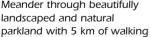
Car parking close by. Free coach parking











The Formal Gardens are



Birr Heritage Town

Birr. Co. Offalv

Turning back the clock to the elegance of the Georgian era, Birr has stayed true to its 18th and 19th Century character, with tree-lined malls and avenues and wonderful Georgian Architecture.

The narrow main streets retain their beautiful shop fronts. There are also two churches and a Wesley Chapel built in the gothic style. Birr Castle Gardens and Science Centre is a must see.



Visiting

Location

Eircode R42 KC56: Birr is just 35 minutes north of Nenagh and is located at the junction of the National Routes,



SatNav: Latitude/Longitude 53.0960, -7.9105

Information

Great range of accommodation, restaurants, cafés and shopping available

Public on street parking

Roscrea Heritage Centre

—Roscrea Castle & Damer House

Roscrea, Co. Tipperary

Roscrea Castle consists of a gate tower, curtain walls and two corner towers dating from the 1280s. The rooms are furnished and some house exhibitions.

Built in the early 18th century in the Queen Anne style, Damer House is an example of pre-Palladian architecture. Within the complex, there is a restored mill displaying original St. Cronan's high cross and pillar stone.



Roscrea Heritage Centre – Roscrea Castle & Damer House, Castle Street Roscrea, Co. Tipperary, E53 F652 Tel: 0505-21850 roscreaheritage@opw.ie www.heritageireland.ie



SatNav: Latitude/Longitude 52.9551. -7.7980

Opening Times

Mar 26 to Sept 30 Daily 10:00-18:00h Last admission 45mins before closing

Admission Rates

Adult €5, Senior/Group €4 Child/Student €3 Family €13 Guided tours on request

Parkina

Public car & coach park close to site

Holycross Abbey

Thurles, Co. Tipperary

Holycross Abbey is one of Ireland's National Monuments. Anyone interested in ecclesiastical sites will have this at the top of their 'to visit' list. Founded in the 12th century by Donal Mor O'Brien for the Benedictine Order, but later transferred to the Cistercians. it was abandoned in the 1600s. The Abbey has been lovingly restored to its former glory as one of Ireland's finest Irish 15th century churches



Holycross Abbey Holycross Village Co. Tipperary, E41 PH01 holycrossabbeytours@gmail.com www.holycrossabbev.ie

SatNav: Latitude/Longitude 52.6397, -7.8681

Information

Great range of accommodation. restaurants, cafés and shopping available

Parking

Ample parking availabile





Nenagh

Nenagh, Lough Derg, Co. Tipperary

Welcome to Nenagh 800

2020 sees Nenagh celebrating

800 years of the development

Nenagh. Follow social media

@Nenagh800 for events and

and history of the town of



town a visitor walking its streets can view or visit its Franciscan Friary ruins, old Jailhouse block and gateway, restored Courthouse, newly reopened Castle, and the Nenagh Heritage Centre in the old Governor's House.

As a compact

Close to Lough Derg where you can try sailing, canoeing and boat hire. Try one of the many walking and cycling routes that start in the town or eniov Nenagh Town Park.

Visiting



Nenagh Tourist Office Nenagh Arts Centre Banba Square, Nenagh Co. Tipperary, E45 Y660 Tel: 067-31610 director@nenagharts.com www.nenggh.ie www.tipperarycoco.ie



Location

West of the M7 Dublin to Limerick motorway, exits 24 & 26 9km east of Lough Derg

SatNav: Latitude/Longitude 52.8642. -8.1975

Information

Historic buildings, restaurants, cafés, accommodation, and shopping available. Follow Social Media @ Nenagh800 for events throughout the year



Parking

Ample parking available









gatherings.

BUY AN OPW HERITAGE CARD & EXPLORE IRELAND'S **WONDERFUL HERITAGE**



Unlimited access for up to one year

€40

€30

€10

€90

Adult

Senior

Child/Student

Family

Heritage Cards can be purchased at participating heritage sites

by phone: 01-647 6592 / Lo Call 1850-600 601

Find us on Facebook



Full details: www.heritageireland.ie





John Hanly & Co. Ltd

Factory Shop

Nenagh, Lough Derg, Co. Tipperary

A unique shopping experience

John Hanly & Co. Ltd was established in 1893 and since then has been weaving quality fabrics and accessories in cashmere, merino wool, lambswool and mohair. These products are sold to top brands, designers and quality retailers around the world.

In the Factory Shop see the complete collection of Hanly scarves, shawls, throws, gents and ladies jackets and tweed caps. The shop also stocks an extensive selection of quality Irish Knitwear, table linen and unique crafts and gifts from all over Ireland.

The Factory Shop is open only when the factory is open. During holiday time it

is advisable to ring in advance to make sure the shop is open.

10% discount applicable on presentation of this guide at the factory shop.



John Hanly & Co. Ltd Ballyartella Woollen Mills Nenagh, Co. Tipperary, E45 P789 Tel: 067-24278 office@johnhanly.com www.johnhanly.com

Location

Situated in Ballyartella just 1km off the R495 (the Nenagh to Dromineer Road) Follow the signs

SatNav: Latitude/Longitude 52.9019, -8.2397

Opening Times

Open 10:00–18:00h Monday to Friday (closed 12:45-13:15h)

Information

Orders shipped world wide

Parking

Free car parking on-site







Lorrha Monastic Village

Lorrha, Co. Tipperary

Lorrha Monastic Village, founded in 550AD by Saint Ruadhán, boasts an ancient Holy Well, a 10th century church, Dominican Priory and an Augustinian Priory. Within driving distance is Lackeen Castle and Redwood Castle. This village is on the Beara Breifne route. Local volunteers run the shop, tea-rooms and heritage centre—the focal point of the village.



SCÉAL Café

Lorrha Hall, Lorrha, Nenagh Co. Tipperary, E45 A097 Tel: 087-203 1798 / 086-330 8172 info@visitlorrhadorrha.com

www.visitlorrhadorrha.com

SatNav: Latitude/Longitude 53.0945, -8.1224

Opening Times

Shop/tea-rooms/heritage centre Mon to Fri 09:30-16:30h Sat & Sun 09:30-14:00h

Admission Rates

Self-guided (Free) Guided tour €7pp

Information


Package deals on tour/dinner & visits to other sites arranged

Beara Breifne Way

Journey across six mountain ranges and along the banks of the River Shannon, and discover the historic links to Dónal Cam O'Sullivan Beare's fourteen-day march as you walk in his footsteps. www.bearabreifneway.ie



County Clare is amazing. Take it ALL in!



Take the time to EXPLORE County Clare, and be rewarded with wonderful experiences and



- The amazing beaches, cliffscapes, and seascapes along Clare's Wild Atlantic Way.
- The spectacular Loop Head Peninsula, and the Shannon Estuary Way.
- The famous Burren and Cliffs of Moher UNESCO Global Geopark.
- Ireland's Hidden Heartlands the River Shannon, the East Clare
 Lakelands, and Lough Derg Blueway
 for great activities.
- Welcoming towns and villages offering a wealth of dining options, historical attractions, traditional entertainment, and craft shopping.
- Wonderful activity, sporting, leisure, and heritage attractions.

For great ideas, check out VisitClare.ie

















Mountshannon

Mountshannon, Lough Derg, Co. Clare

A beautiful & scenic village dating to the 18th century



Mountshannon is an attractive village near the Clare shoreline of Lough Derg which offers many amenities to visitors. Activities include golfing, woodland walking, cycling, boating, fishing and swimming. The locality has some very interesting historical sights

such as Ringforts and a

Wedge Tomb know locally as

"The Dolmen". No visit would be complete without a trip to Holy Island one of the most famous monastic settlements in Ireland established in the 8th Century. Its many attractions include a well preserved Round Tower, the ruins of six churches and a cell like structure which is one of the most extraordinary buildings in Ireland. Boat trips and quided tours available.

The focal point of the village of Mountshannon is Aistear Iniscealtra, a 4.5 acre community park. There are over three and a half thousand trees, plants and shrubs planted throughout the park. A large green area has been retained for recreational and relaxation purposes.

Visiting Contact



Mountshannon Lough Derg, Co. Clare www.mountshannon.com

Located on the shores of Lough Derg, East Clare on the R352

SatNav: Latitude/Longitude 52,9319, -8,4279

Information Restaurants, Pubs and Cafés

There is on street parking available



O'Briensbridge Village

O'Briensbridge, Co. Clare

A haven for walkers and anglers



The picturesque village of O'Briensbridge is linked to its sister village, Montpelier in County Limerick on the other side of the river Shannon, by a stone bridge built by Turlough O'Brien in 1506.

The section of the river just down from O'Briensbridge is a very popular angling and water sports spot. Just upstream at Parteen the flow of the Shannon is diverted into a man-made canal—built to allow navigation of boats and barges to the city of Limerick. Today, the canal is being developed as an attractive area for recreation and water activities.

The village has a public playground, picnic area and is also the starting point for the O'Briensbridge - Old Barge Loop Walk. Along this trail you can experience a little piece of history, as it includes the old canal towpath used, in years passed, for horses to pull barges up the waterway.



O'Briensbridge, Co. Clare

www.clare.ie

From the M7 take exit 27 into Birdhill and follow signs to O'Briensbridge From Limerick take the R463 towards Killaloe

SatNav: Latitude/Longitude 52.7535, -8.4985

Information

For fishing O'Briensbridge is a good coarse angling base

Parkina

There is ample car parking available in the village





Lough Derg Blueway

Clare, Tipperary and Galway

It's time for you to visit!



Imagine the scene: 13,000 hectares of clear water surrounded by beautiful and dramatic countryside in three Irish counties (Clare, Tipperary and Galway), and traversed by a series of on-water and water-side trails that provide the opportunity for exhilarating activities and adventures.

Blueway trails link towns and villages across Ireland's waterways. Enjoy looped walks dotted around the Lakelands Lough Derg, where you can enjoy magnificent scenery and sample delicious local food.

You can experience

these trails solo, or with family or friends, by canoe, paddleboard, bicycle, or on foot. And, there is even

more to enjoy on a break, including historical attractions, entertainment, events, great eateries, craft shopping, and cosy places to stay.



Contact Lough Derg Blueway www.discoverloughderg.ie

Location The Lakelands of Lough Derg

Information

Lough Derg Blueway covers the counties of Clare, Tipperary and Galway and offers a wide variety of accommodation, visitor attractions and services along the route. Further information is available from the regions tourist offices









Ballina Killaloe

Birthplace of Brian Boru

Ballina Killaloe, Lough Derg, Co. Clare

On Limerick's Doorstep

Just under 20 minutes from Limerick, Killaloe was once Ireland's capital as the 11th century seat of Brian Boru (940-1014), High King of Ireland.

Killaloe connects Clare and Tipperary with a 13 arch bridge to the village of Ballina. 13th century St. Flannan's Cathedral, unique for its stone carving inscriptions is in Killaloe, while

both villages host restaurants, galleries and shops as well as a Sunday Farmers Market.

The Lough Derg Way & The East Clare Way walking routes offer spectacular views of Lough Derg along the way. Ballina Killaloe is a popular spot for fishing and many watersports activities.





Ballina Killaloe Tourist Office Eircode V94 NW1K (seasonal)

Nengah Tourist Office Eircode E45 Y660 Tel: 067-31610

20 minutes from Limerick

SatNav: Latitude/Longitude 52.8073, -8.4402



Information A range of restaurants, cafés, shopping and accomodation

Parking Ample parking available



available





Visit East Clare

East Clare, Co. Clare





East Clare encompasses the spirit of Ireland's Hidden Heartland's. Get active in Nature and explore the region's natural hidden treasures by exploring great walking trails, greenways and woodlands.

Your ultimate holiday experience!

Enjoy pristine waterways with boating, fishing, kayaking & paddling and experience the beauty of the River Shannon as it settles into the picturesque Lough Derg.

Every season delights the visitor with traditional music played all year round by world class musicians in every Community.

The history of storytelling in Ireland is celebrated not only in song, but is integral to the multitude of festivals embracing Irish Culture and Heritage; the Artists and Artisans are rivaled only by the spectacular nature and scenery.

An abundance of choice with quality local produce and a warm welcome will entice you to stay. A choice of accommodation from high standard B&B's to Self-Catering properties to luxurious hotel rooms is waiting for you!

East Clare... she is the perfect creature... natural in every feature...

Nestled in between the Wild Atlantic Way and Ireland's Ancient East is Ireland's Hidden Heartlands—a magical place to uncover.

Come Visit. Play. Relax. Stay.



COMHAIRLE CLARE
CONTAE AN CHLÁIR COUNTY COUNCIL

Various locations in East Clare

Jan: Shannonside Winter Music Festival, Sixmilebridge & Bunratty

Mar & Apr: St. Patrick's Day parades in Killaloe, Sixmilebridge, Scarriff,

Seed Share @ Irish Seed Savers,

Blossom Harp Festival, Tuamgraney May & Jun: Bodyke Festival

Tulla Traditional Music Festival

Tuamgraney Community Weekend

Mountshannon Arts Festival

Killaloe Chamber Festival

Bealtaine National Festival—events all over East Clare

Jul & Aug: Féile Brian Ború, Killaloe

Scariff Harbour Festival

Feakle International Traditional

Music Festival Tulla Weekend of the Welcomes

Kilmurry Harvest Festival

National Heritage Week—events all over Fast Clare

Sep & Oct: A Taste of Lough Derg—

events all over East Clare

Quest Lough Derg, Killaloe/Ballina

Dawn Walk on Ballycuggaran, Killaloe

Mountshannon Trad Fest

Kincora Trad Fest, Killaloe









East Clare is the perfect destination for those who wish to delve into Clare's rich heritage. From monastic and ancient sites, such as Holy Island, to churches, cathedrals and abbeys, spanning over 8 centuries, you will be spoiled for choice!


The best way to enjoy the local culture, the music, the stories and the people is to immerse yourself. Check out the numerous festivals and events celebrating traditions within local communities. For further information go to www.visiteastclare.ie or check out Facebook.







Counties Clare, Tipperary, Galway







The Lough Derg Lakelands

Lough Derg has 179 km of indented shoreline, stretching over 40 km from Portumna at its northern tip to Killaloe and Ballina in the south. 12 kms, at its widest point, Lough Derg is an area of great charm, natural beauty and heritage.

Many exciting activity options are available in the Lough Derg area that will inspire, relax or energise you. Spectacular countryside terrain and the wonderful waters of the lake make an ideal setting for many pursuits.





The Lough Derg Blueway

13,000 hectares of clear water surrounded by beautiful and dramatic countryside provides the opportunity to experience on-water and water-side trails, exhilarating activities, and adventures. Experience the Lough Derg Blueway by canoe, paddleboard, bicycle, on foot, cruising or angling. The Blueway is a 160km paddle trail that can also be enjoyed through a whole series of walking loops, routes and trails each bringing the magnificent lake into view

The White Tailed Eagle

In 2013 the first white tailed eagles born in Ireland in over a century hatched near Mountshannon on Lough Derg. These amazing birds and chicks can be easily viewed using binoculars and scopes from the shore at Mountshannon Harbour or the bird hide in Mountshannon. There is also a bird hide in Portumna to view the eagles that have nested there.



Towns & Villages

Towns and villages like Killaloe, Ballina, Portumna, Mountshannon, Nenagh and beyond offer a wealth of lively pubs, bistros and fine dining options as well as, antiquities, fine architecture,



Lough Derg





traditional Irish music, local art and craft pieces and great shopping.

Whether you visit for a day or a week, opt for a cruiser, the luxury of a stately home, the facilities of a hotel, or the fun of a farmhouse holiday, you'll find that perfect holiday accommodation in the Lough Derg area.

More Information

Lough Derg is a destination bursting with locations, experiences, sites, and activities to explore. This information offers only a flavour of the possibilities. For comprehensive information, and further details you are best advised to ask locally and log onto www.DiscoverLoughDerg.ie

Over 90 heritage sites are accessible around Lough Derg as the lake has a long history of habitation and its shores have been settled since prehistoric times. In the early medieval times it served as an integral part of the water highway from the Atlantic Ocean to the Irish midlands and beyond. Climb the 101 steps of the 13th Century Nenagh Castle or travel back in time at The Irish Workhouse Centre in Portumna. Holy Island/Inis Cealtra in the middle of Lough Derg is a must visit to explore the heritage and history of Lough Derg.





Contact www.DiscoverLoughDerg.ie



Location Counties Clare, Tipperary, Galway

SatNav: Latitude/Longitude

HISTORIC SITES

Portumna Castle 53.0927, -8.2185 Nenagh Castle 52.8650, -8.1981 Holy Island 52.9151, -8.4517

LAKESIDE TOWNS & VILLAGES

Dromineer 52.9248, -8.2756 Killaloe|Ballina 52.8088, -8.4475 Terryglass Village and Harbour 53.0564, -8.1987 Mountshannon 52.9317, -8.4298 Nenagh 52.8650, -8.1981 Ogonnelloe 52.8869, -8.4589 Portore/Garrykennedy 52.8926. -8.3576

Portumna 53.0927, -8.2185 Puckane 52.9318, -8.2385 Scarriff 52.9088, -8.5331 Tuamgraney 52.8985, -8.5410 Whitegate 52.9505, -8.3729 Woodford 53,0521, -8,4002

VIEWING POINTS

Ballycuageran Woods 52.8346, -8.4625 Lookout 52.8795, -8.3948 Millennium Cross 52.8553, -8.3978 Portumna Forest Park 53.0904, -8.2452 Tountinna 52.8472, -8.3922

LAKESIDE PARKS

Two-Mile-Gate 52.8346, -8.4625 Castlelough 52.8870, -8.3942 Dromineer 52.9248, -8.2756 Balling 52 8102 -8 4415 Mountshannon 52.9317, -8.4298













Portumna

Portumna, Lough Derg, Co. Galway

On Lough Derg. Ireland's pleasure lake

A Medieval Town set on the idyllic banks of Lough Derg, Portumna is a main centre for hire cruisers and watersports. Activities include walking, cycling, golf, go-karting and equestrian sports.

Portumna's public Forest Park offers a first-class wheelchair and buggy-friendly walkway and viewing platform along with other forest walks.

Portumna Castle and Gardens is a semi-fortified house built in 1618 with grounds. The ground floor of the castle is open to the public.

Portumna is also a great base for a wide range of



local activities & attractions, including The Irish Workhouse Centre, Dominican Priory, Pallas Karting & Paintball, Shannon Cruising, Portumna Golf Club, Portumna Heritage Trail, the Friday Country Market and much more.

There is free parking available all over Portumna.

isiting



Portumna

Lough Derg, Co. Galway, H53 WC63 www.visitportumna.com www.discoverloughderg.ie



Portumna is a town in the South-East of County Galway, on the border of County Tipperary. The town is located to the West of the point where the River Shannon enters Lough Derg



Great range of accommodation. restaurants, cafes and shopping available

Free on-street and off-street public parking available adjacent to the town centre and amenities



Clare Heritage & Genealogy Centre

Burren National Park Information Point

Corofin, Co. Clare

Trace your roots & discover your past

Founded in 1982, this flagship Genealogical Centre has the largest collection of genealogical material housed in any one place, to enable persons with Co. Clare roots to trace their forebears. The parish registers from all of Co. Clare's 47 parishes form the core of a unique database that includes a range of Civil Records comprising rentals, valuations, tithe assessments, estate maps and papers, census returns, obituaries and gravestone inscriptions.

Located within the campus is the Clare Heritage Museum, an awardwinning presentation of the material aspects of

19th century social, educational and folk life. The Burren Information Point provides information on the Burren National Park and includes free guided walks of the National Park in addition to a free Bus service to the Park from May to August.



Contact

Clare Heritage & Genealogy Centre Church Street Corofin, Co. Clare, V95 X270 Tel: 065-683 7955 clareheritage@gmail.com www.clareroots.com

Location

13km north of Ennis, on R476

SatNav: Latitude/Longitude 52.9420. -9.0653

Opening Times

All year, Mon to Fri, 09:00-17:00h Museum: May to Oct, 10:00-17:00h **Burren Information Point:** Apr to Sep 10:00-17:00h

Admission Rates

Museum: Adult €4. Children (5 years or under) Free. (6-18 years) €3

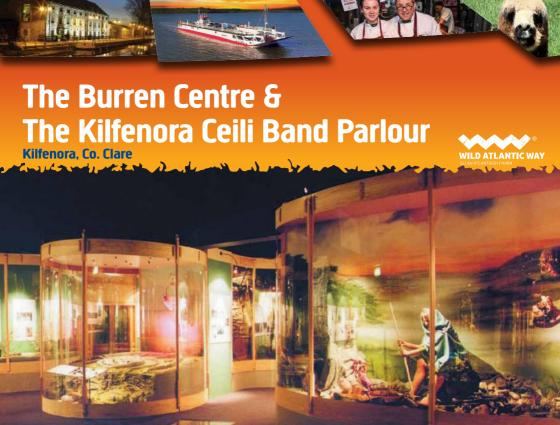
Tourist Information Point, Burren National Park Information Point located at the Centre Free Bus to Burren National Park daily from May to August

Parking

On-street for cars and coaches







Gateway to the Burren

The story of the Burren is excitingly captured in 'A Walk Through Time' multidimensional exhibition at The Burren Centre in Kilfenora. The story unfolds through a series of vignettes, models, slides, artefacts and information panels.

Visitors get a comprehensive introduction to the geology, flora and fauna of the region, and an understanding of the history and effects of man on the unique landscape.

Beautifully displayed artefacts, original works of art and enthralling life-like reproductions of human activity combine to provide an insight into the rich heritage of the Rurren

A visit to The Burren Centre Tea Rooms is a must where vou will find all the best in traditional home made cuisine. Browse in the Craft Shop where exquisite locally produced crafts are on sale. A must see tourist

The Kilfenora Ceili Band Parlour

Take a walk down memory lane and enjoy the exciting new exhibition entitled The Kilfenora Ceili Band Parlour which explores the music and history of this internationally renowned band. Exhibits provide a unique opportunity to trace the music and history of the internationally renowned Kilfenora Ceili Band. With the help of top of



the range visual displays, artefacts, musical instruments, artwork and acoustics the music of The Kilfenora Ceili Band will visually and aurally come to life before you. The exhibition is in an intimate setting and will take you on a rare musical treat of the music of the new and old band. If you plan on visiting the Burren region this is a musical journey of discovery not to be missed, it has to be experienced.

The Burren Centre and The Kilfenora Ceili Band Parlour (Gateway to the Burren) Kilfenora Co. Clare, V95 W523 Tel: 065-708 8030

info@theburrencentre.ie www.theburrencentre.ie

On the R476 between Ennis and Lisdoonvarna, 24 km from Ennis, 8 km from Lisdoonvarna, 8 km from Ennistymon and 22 km from Ballyvauahan

SatNav: Latitude/Longitude 52.9902. -9.2165

Opening Times

Open daily. Last admission half an hour before closing time Mar 12 to May 31, 10:00-17:00h June 01 to Aug 31, 09:30-17:30h Sept 01 to mid-Oct, 10:00-17:00h

Admission Rates

Adult €6. Student/Senior €5 Children (6 years or under) free (6–16 years) €4 Family (2+4) €20

Information

Tea Rooms, Craft Shop Fáilte Ireland Visitor Information Point

Parking

Free parking for cars and coaches

















Ireland's Premier Show Cave


Aillwee continues to welcome visitors to The Burren for over 40 years. Awarded Family Venue of The Year from Irish Hospitality Awards and Best Tourism Experience from FBD Clare Business Excellence Awards, time spent at Aillwee Cave and Birds of Prey Centre promises memorable and educational experiences, scenic photo opportunities and a great day out!

Aillwee welcomes you to its underground surprises—CAVE of beauty. Expert guides will accompany you during your leisurely tour. Take a 35 minute stroll through the beautiful caverns, over bridged chasms, under weird formations and alongside the thunderous waterfall, which sometimes gently sprays the unsuspecting visitor!

> Marvel at the frozen waterfall and explore the hibernation chambers of long-extinct brown bears. Your guide will bring you safely back to the outside world, where you can shop and browse through distinctly different Gift

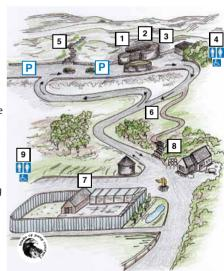
Shops housed in an awardwinning complex.

An Experience Not To Be Missed!



Aillwee Cave— The Cave underground

The Burren is a place full of wonder, beauty and discovery.



FACILITIES ON SITE

- 1. Information, Cave Tours
- & Cave Entra
 2. Gift Shops
 3. Tea Rooms
 4. Toilets

IONS OF EXCELLE

Woodland Craft Courses Birds of Prey Centre



6. Woodland Craft Village with daily demonstrations, the Archery Range,





Cave Educational Centre



Birds of Prey Educational Centre



The Birds of Prey Educational Centre is set against the most stunning backdrops the Burren can offer and is home to one of the largest and most varied collection of Birds of Prey in the county—Eagles, Falcons, Hawks and Owls. Interactive information boards and audio guides provide further insight into all aspects of Birds of Prey. Daily flying displays provide a rare opportunity to see many species in dramatic free flight.



Burren Gold Cheese

The Farm Shop at Aillwee has been the production site for the

award winning Burren Gold Cheese since 1985.

Milk for the farmhouse cheese is sourced from a neighbouring farm, where their Friesian Dairy Herd graze the unique rich grasses and herbs of the spectacular Burren region of North County Clare. Burren Gold is a firm textured Gouda style cheese with a rich creamy taste. It comes in a variety of flavours — Plain, Smoked, Cumin, Garlic & Nettle and for something a little more exotic-Piri Piri. Why not pop in to the Farmshop and taste some delicious Burren Gold Cheese! You may even be lucky enough to see the cheese maker at work.



A Hawk Walk

This is a once in a life time opportunity to interact with some of nature's top predators. Guided and instructed by experienced Falconers, this hour long 'Walk with a Hawk' through hazel woodland and across Burren Limestone pavement is tailor made for anybody seeking a totally unique experience. To make a booking and for further details—Tel 065-7077036.



Visiting

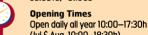


Aillwee Cave Ballyvaughan, Co. Clare, H91 AX26 Tel: 065-707 7036 info@aillweecave.ie



Location 5 km south of Ballyvaughan, Co. Clare just off the R480

SatNav: Latitude/Longitude 53.0918, -9.1503



(Jul & Aug, 10:00–18:30h) NB. End of Nov and all of Dec mornings only



Information Gift Shop and Tea Room. Farm Shop

with Cheese and Fudge Making

Parkina

Extensive parking for cars and coaches

Coucles f y 0 \$



Gift Shop and Tea RoomVisit the gift shop and choose from a treasure trove of crafts and gifts and then sit back in the tearoom and enjoy a homemade scone and a hot

Lunches are available throughout the day.

cup of coffee...







Poulnabrone Dolmen

Carron, Co. Clare

Portal Tomb that dates back to 3200 BC



The Burren's built history has left the ruins of round towers, ancient churches, high crosses, tombs, and holy wells.

On the side of the main R480 road from Corofin to Ballyvaughan, the Poulnabrone Dolmen is one such example of the Burren's built history. This ancient portal tomb dates back to the Neolithic period, 3200BC. It comprises of a tabular capstone supported by two slender portal stones, and bordered by a nearby cairn.

While it is one of over 150 dolmens in Ireland. the magnificence of this dolmen means that it is often regarded as one of Ireland's most photographed monuments.

The final resting place of some of the first farmers of the Burren, it is a mystical place to wind down after a long day, as one sits in the peaceful and scenic surroundings of this unique landscape. While there take a picture through the dolmen as the sun descends in this special place.

Visiting



Location

Near Carron, just off the R480 road from Corofin to Ballyvaughan

SatNav: Latitude/Longitude 53.0469, -9.1409

Parking Off road parking



Caherconnell Fort

& Sheepdog Demonstrations

Carron, Co. Clare

A modern experience of our magnificent past



The Fort

A family run business, Caherconnell Fort is one of the best preserved stone forts in the Burren. The impressive visitor centre at Caherconnell provides a modern experience of our magnificent past.

Ongoing excavations by the Caherconnell Archaeological Field School have yielded fascinating results, enhancing Caherconnell's reputation as a prominent archaeological site.

Sheepdog Demonstrations

Home to the only sheepdog demonstrations in the Burren. Caherconnell has featured on national television, in local and national press

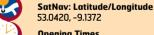
and is a proud Trip Advisor & CIE Tours International Award of Excellence winner. Demonstrations daily March to October. Please see www.Caherconnell.com/times/ for demonstration times.

Caherconnell Fort Carron, Co. Clare, V95 YK31 Tel: 065-708 9999 info@caherconnell.com www.caherconnell.com



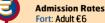
Location

28km from Ennis and 10km from Ballyvaughan on the R480



Opening Times

March, April & Oct 10:00–17:00h May, June & Sept 10:00–17:30h July & Aug 10:00-18:00h



Sheepdog Demonstrations: Adult €6

Combined Ticket:

Adult €10 Family & Group rates available

Information

Café offering hot lunch, home baking and fresh farm food a speciality. Extensive shopping

Parkina

Free monitored parking for cars and coaches









Burren Smokehouse

Lisdoonvarna, Co. Clare



Taste Smoked Irish Organic Salmon from the Burren!



Taste, Learn, Shop at the Burren Smokehouse with its two different visitor experiences. In one, you will learn all about their history on pictorial storyboards and the way they smoke their Irish Organic Salmon. Watch a video about the smoking process (in different languages), explore the kiln and taste the smoked salmon

In the second, self-quided & interactive visitor centre, "Taste the Atlantic—The Salmon Experience", you will immerse yourself in the story of Irish Salmon. Follow it through time and watch the legend of the Salmon of

Knowledge unfold before your eyes. Learn about modern aquaculture, solve jigsaw puzzles and quizzes! Suitable for school kids and adults.

This family-owned business is passionate about local foods that you can buy in their Gourmet Shop, and even send to friends and family.



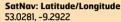
Contact

Burren Smokehouse Ltd Lisdoonvarna, Co. Clare, V95 HD70 Tel: N65-707 4432 sales@burrensmokehouse.ie www.burrensmokehouse.ie



Location

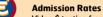
In Lisdoonvarna. N67 route 10km from the Cliffs of Moher





Opening Times

Jan & Feb 10:00—16:00h Mar 10:00-17:00h Apr to Aug 09:00-18:00h Sept to Dec 10:00-17:00h



Video & tasting free. Pre-booked full presentation & more available. Rates for "Taste the Atlantic" see website

Information

Gourmet Food Store and Craft Shop Gastro-pub & Microbrewery in the Roadside Tavern next door

Parking

Free car and coach parking at the Visitor Centre











Doolin Cave

Doolin, Co. Clare



Journey to the Great Stalactite

Follow the footsteps of the men who discovered the Great Stalactite in 1952. Guides will lead you on a 45-50 min tour



through the Burren underground where you will see the many wonders of this karst landscape preserved in the natural cave. A seabed, fossils, and one of the longest Stalactites in the World accessible to the public, await you in the chambers and passageways.

After your tour—take a stroll on the farmland nature trail, relax in the visitor centre, enjoy tea or coffee and home baked goods at the café and/or browse in the gift shop, which houses Doolin Cave Pottery.

The award-winning Doolin Cave is conveniently located along the Wild Atlantic Way in the heart of the Burren. Only 7miles/12km from the Cliffs of Moherl

Doolin Cave Doolin, Co. Clare, V95 R299 Tel: 065-707 5761 tours@doolincave.ie www.doolincave.ie

Location

On the western edge of The Burren, an extensive karst area of North West Clare. Located 7miles/12km from the Cliffs of Moher

SatNav: Latitude/Longitude 53.0419, -9.3450

Opening Times

Open daily year round 10:00-17:00h Closed Dec 22-26 See website for further details

Admission Rates

Adult €15, Child €8 Family €45/€50

10% Discount on Prices Above when you show this guide















Doolin2Aran Ferries



Doolin. Co. Clare

WILD ATLANTIC WAY

Garrihys, the Original Cruise Company

Boat Trips from Doolin to the Aran Islands, daily departures at various times throughout the day. Visit the spectacular Dún Aengus Fort on Inis Mór, get away from it all on Inis Meáin or take a quick trip to the smallest one—the beautiful island of Inis Oirr. You can visit an island and the Cliffs of Moher in the same dav.

Take a cruise to the Cliffs of Moher

Look up at the maiestic beauty of the Cliffs of Moher from below and see the Harry Potter cave and everyone's favourite birds, the Puffins in action on the 1 hour voyage of discovery.

The Fleet

Garrihy's Doolin2Aran Ferries have the largest, fastest and most comfortable fleet of ships sailing from Doolin.

Come sail on the two newest ships on Ireland's Wild Atlantic Way—the "Star of Doolin" and the "Spirit of Doolin".

Inis Mór is now only 35 minutes from Doolin by boat!



Doolin2Aran Ferries Doolin Pier, Doolin Co. Clare, V95 HE3F Tel: 065-707 5949 info@doolin2granferries.com www.doolin2granferries.com www.doolinferries.com

Location

Doolin Pier From Galway: N18 to Kilcolgan, turn right onto N67 for Lisdoonvarna From Limerick, Ennis or Killimer Car Ferry: follow signs to Lahinch/Cliffs of Moher

SatNav: Latitude/Longitude Doolin Pier 53.0156, -9.4051

Sailing Times Sailings operate 7 days per week,

Mar to Nov 01 Office open from 08:00-21:00h Typical Sailings: Aran Islands: 10:00h Cruises: 12:00 and 15:00h

Sailings are weather permitting and subject to change. Please phone for up to date times

Information

Tea/Coffee/Snacks available at the pier

Parking Paid Parking available at pier











Doolin Ferry Co—Bill O'Brien's

The Original Doolin Ferry

Doolin, Co. Clare

WILD ATLANTIC WAY

Visit all 3 Aran Islands & the Cliffs of Moher



Operating since 1970 and celebrating 50 years in business in 2020.

To celebrate this milestone a second express ferry has been launched into the fleet, the Aran Islands Express to complement the existing Doolin Express. There can be

no confusion. when you travel upon an express ferry with Doolin Ferry Co, you're travelling on the fastest and most comfortable ferries from Doolin

Set sail to a place lost in time and visit the Aran

Islands or book one of the Cliffs of Moher Cruises which depart every hour.

Enjoy the Crew's expert knowledge with on board commentary.

Fáilte ar bord-Welcome aboard with the Doolin Ferry Co. #doolinferryco

Doolin Ferry Co-Bill O'Brien's No.1 Doolin Pier Doolin

Co. Clare, V95 DR74 Liam: 065-707 5555 / 087-958 1465 info@doolinferry.com www.doolinferry.com

Location

From Galway: N18 to Kilcolgan, turn right onto N67 follow to Ballyvaughan-Lisdoonvarna-Doolin From Limerick/Shannon/Ennis: follow signs to Cliffs of Moher via Ennistymon-Lisdoonvarna-Doolin Follow Doolin Pier signs to the water

SatNav: Latitude/Longitude 53.0148, -9.4044

Sailing Times Aran Islands: Depart No.1 Doolin Pier, hourly from 10:00-13:00h; 14:30h and one way only at 17:30h Cliffs of Moher Cruise: Depart No.1 Doolin Pier, hourly 12:00-16:00h and at 17:15h. Office Opening Times: 08:00-18:00h daily, Mar-Nov Save 30% on your booking by booking ahead online. Use discount code AV10 for additional 10% saving!

Information

Download Aran Island maps to your phone from link: www.doolinferry. com/aranislandmaps

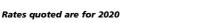
Pay and display parking on quayside














Cliffs of Moher Visitor Experience

Liscannor. Co. Clare







A world class visitor experience

Burren & Cliffs of Moher UNESCO Global Geopark

The Cliffs of Moher are a Signature Discovery Point on the Wild Atlantic Way. Looming over Clare's west coast, the magnificent Cliffs of Moher stretch for 8 kilometres and rise to 214 metres over the Atlantic Ocean. The Cliffs of Moher are home to Ireland's largest mainland seabird colony with up to 30,000 breeding pairs.

There are over 600 metres of pathways and viewing platforms along the cliff edge, which allow the visitor to enjoy a spectacular and healthy cliff walk. The amazing views of the Cliffs, the famous Aran Islands, Kerry Mountains, Galway Bay, O'Brien's Tower and the thousands of seabirds make the Cliffs a magical place. If you are lucky, you will hear and see the Cliff's Buskers playing traditional music along the Cliff pathways. Talking telescopes are dotted along the paths.

Eco-friendly Visitor Centre

The Visitor Centre opened in 2007 and is set into the hillside offering an all-weather experience. The Centre is a unique structure which minimises the visual imprint on it's setting and makes significant use of eco-friendly features such as geothermal heating, extensive recycling and state of the art waste management.

What is included in Admission?

The admission ticket covers all on site attractions including the following: access to the visitor centre with its array of cafes and gift shop, family friendly safe pathways and viewing areas with full wheelchair and buggy accessibility, O Brien's Tower with it's panoramic views and free tours, access to the interactive Cliffs exhibition, free wi-fi, craftworkers street with it's variety of bespoke shops, mobility vehicle, water refill stations and free parking.

CLIFFS OF MOHER

Wild Atlantic Way Discovery Point

Visitor information leaflet and sitemap available in 14 languages.

Save time and money by booking online at www.cliffsofmoher.ie TOP TIP: Stay the night in County Clare and visit in early morning to avail of reduced rates (available online only), and enjoy a much quieter, peaceful experience.



Contact

Cliffs of Moher Visitor Experience Cliffs of Moher, Co. Clare, V95 KN9T Tel: 065-708 6141

info@cliffsofmoher.ie www.cliffsofmoher.ie

Location

R478 10km North of Lahinch (10 mins drive) R478 8km South of Doolin (8 mins drive) N85 (R478) 45km North of Ennis (40 mins drive)

SatNav: Latitude/Longitude 52.9714. -9.4235

Opening Times

Nov, Dec, Jan & Feb: 09:00—17:00h Mar, Apr, Sept & Oct: 08:00—19:00h May, Jun, Jul & Aug: 08:00—21:00h Closed Dec 24, 25 & 26

Admission Rates

Save time and money by booking online at

www.cliffsofmoher.ie

Reduced rates available online only for off peak visits (08:00–10:59h & 16:00h—close) Early bird and sunset visitors will be rewarded with a much quieter

peaceful experience Information

Cliffs View Café, Puffins Nest Café, Gift & Souvenir Shop, Craft Shops in outdoor Market Street, safe paths and walkways, O'Briens Tower

Parking

Onsite parking, disabled parking, mobility vehicle, local shuttle













Burren and Cliffs of Moher UNESCO Global Geopar



The Rock Shop

Gift Shop & Tearoom

Liscannor, Co. Clare



Fossils, Gems, Minerals and Jewellery

At The Rock Shop view an exciting range of gemstones and gifts sourced from Ireland and around the world. Jewels and jewellery to suit all tastes and budgets, and of course Rocks, Fossils and Mineral Specimens for collectors young

With displays of precious and

semi-precious stones, onyx, Connemara Marble and a huge selection of healing crystals, you are sure to find something beautiful and unique.

There is a presentation room with a FREE audio visual presentation outlining the history of quarrying the famous

Liscannor flagstones from the nearby Cliffs of Moher.

The Tearoom is open All Year Round. Enjoy delicious home baked scones and cakes, soups and much more while relaxing with beautiful views over Liscannor Bay. Shop online at www.therockshop.ie





The Rock Shop Liscannor Co. Clare, V95 AH63 Tel: 065-708 1930 info@therockshop.ie

www.therockshop.ie

Location

On the Wild Atlantic Way just 2km outside Liscannor Village

SatNav: Latitude/Longitude 52.9437, -9.4235

Opening Times Open Daily from 10:00h

Information

On-site Tearoom serving Soup of the Day, followed by a coffee and selection of homemade cakes WiFi available on-site

Parkina

Coach and car parking on-site







Moher Hill Open Farm

Liscannor, Co. Clare



With lots to see and do



Beautifully situated overlooking Liscannor Bay, this Award Winning (Environmental Award) farm is close to Ennistymon, Lahinch, Liscannor and Doolin.

Visitors to the farm can interact with a variety of endearing animals, those typical to Irish farms, and some from more exotic locations including emu, ostrich, llama and a family of Vietnamese pot bellied pigs.

Miniature donkevs and falabella ponies are a great favourite. Meet the new arrival, Andy the Alpaca.

There are a number of purpose built indoor facilities including go-karting, bouncing castle, ball pool and indoor sandpit. Outdoor facilities include animal paddocks, go-karts, mini golf, a fully equipped children's play area and picnic area where you can bring your own or purchase from the tuck shop and newly built coffee shop. Antique farmyard machinery also on display. Visit the new outdoor play area.

2013, 2014 and 2015 winner of the FBD Clare Business Excellence award for Best Tourism Hospitality in Clare.

Contact

Moher Hill Open Farm Cliffs of Moher Road Liscannor, Co. Clare, V95 XK00 Tel: 065-708 1071 / 708 6867 moherfarm@eircom.net www.moherfarm.com

4 km from Liscannor on the R478

SatNav: Latitude/Longitude 52.9572, -9.4183

Opening Times

Apr & Oct W/ends only 11:00-18:00h Open daily May & Sept 11:00—18:00h Jun to Aug 10:00—18:00h Sun 12:00-18:00h

Open Easter, Easter Holidays, Halloween and Santa Village in Dec

Information Picnic area. Tuck shop. Coffee shop

Parking Free on-site parking for cars and

coaches











Dolphinwatch

Carrigaholt, Co. Clare



Meet Ireland's Resident Dolphins!

Dolphinwatch will take you on an unforgettable wildlife adventure at the Mouth of the River Shannon, home to Europe's largest group of bottlenose dolphins.

The dolphins in this Special Area of Conservation are usually seen in family groups. Young dolphins are especially playful, often swimming or bow riding with the boat

On a trip with Dolphinwatch you will encounter a variety of wildlife, learn about nesting seabirds, fascinating coastal geology and maritime history at the mouth of Ireland's longest river.



This family business has a genuine, responsible approach to sharing this unique marine habitat with a live commentary and marine scientists as crew.

Dolphinwatch has Gold Awards in Eco and Sustainable Tourism.

Visiting



Contact

Dolphinwatch Carrigaholt, Co. Clare, V15 NH34 Tel: 065-905 8156 info@dolphinwatch.ie www.dolphinwatch.ie



On the Wild Atlantic Way Take R487 to R488 to Carriagholt Village. Turn left down Quay Road to the Pier at Carrigaholt Castle

SatNav: Latitude/Longitude 52 6040 -9 7108

Sailina Times

Current sailing times posted on the website. Booking on-line or phone for reservation. Booking advisable Trip duration: 2-3hrs. approx

Information

Café and toilet facilities on board Nearest public toilet facility in Kilkee

Free parking at Castle Pier car park









Loop Head Lighthouse

Kilbaha, Co. Clare

WILD ATLANTIC WAY

A Great Lighthouse of Ireland

The enchanting Loop Head Lighthouse is located at the tip of the Loop Head Peninsula at the furthest point west on the Clare coastline and is a discovery point along the spectacular Wild Atlantic Way. The wild and rugged Atlantic coastline, contrasting sharply with the sheltered Shannon Estuary truly sets a breathtaking backdrop to the Lighthouse.

Visitors have the opportunity to be guided to the top of the Lighthouse and take in the magnificent views.

An exhibition focusing on the history of Irish Lighthouses and the people who have operated them since the 17th century is located in one of



the Light Keeper's Cottages. Other highlights in the locality include the Bridges of Ross, an important habitat for cliff nestling birds.

Visit LoopHeadLighthouse.ie to plan your visit

Clare County Council Ennis, Co. Clare, V95 DXP2 Tel: 065-684 6283 tourism@clarecoco.ie www.loopheadlighthouse.ie www.clare.ie www.greatlighthouses.com

25km from Kilkee on the R487 Lighthouse Eircode V15 T292

SatNav: Latitude/Longitude 52.5630, -9.9205

Opening Times

Open April 10 to late September 2020 (see website)

Admission Rates Please visit website

www.loopheadlighthouse.ie

Information

Limited refreshments available on-site

Parking

Free car parking





Clare Playgrounds

County Clare

It's playtime!



While visiting County Clare be sure to look out for the many playground facilities around the county. All designed to provide universally accessible, imaginative and interactive play areas for children aged 0-12 in safe and friendly environments.

North Clare: Corofin, Crusheen, Doolin, Kilmaley, Lahinch, Lisdoonvarna and Miltown Malbay.

South Clare: Cratloe, Newmarket on Fergus, O'Briensbridge, Quin and Sixmilebridge.

East Clare: Feakle, Kilkishen, Killaloe, Mountshannon, Scariff and Tulla

West Clare: Ballynacally, Cappa Kilrush, Cooraclare, Kilbaha, Kildysart, Kilkee, Kilrush, Labasheeda and Lissycasey.

Ennis & Shannon: Tir na Noq in Shannon. Tim Smythe Park and Lees Road in Ennis. And Clarecastle just south of Ennis.

For more information, visit www.clare.ie

SatNav: Latitude/Longitude Ballynacally 52.4352, -9.4438 Cappa, Kilrush 52.3746, -9.3010 Clarecastle 52.4852, -8.5752 Cooraclare 52.4212, -9.2540 Corofin 52.5642. -9.4549 Cratloe 52.4234, -8.1856 Crusheen 52.5623, -8.5345 Doolin 53.1894, -9.2217 Feakle 52.5530, -8.3859 Kilbaha 52.3411, -9.5146 Kildysart 52.4023, -9.6207 Kilkee 52.4041, -9.3846 Kilkishen 52.4817, -8.4431 Killaloe 52.4829, -8.2659 Kilmaley 52.4921, -9.6223 Labasheeda 52.3956, -9.1442 Lahinch 52.5637, -9.2052 Lees Road, Ennis 52.51437, -9.0143 Lisdoonvarna 53.1380, -9.1733 Lissycasey 52.4420, -9.1023 Miltown Malbay 52.5115, -9.2354 Mountshannon 52.5552, -8.2551 Newmarket on Fergus 52.4538, -8.5332 O'Briensbridge 52.4580, -8.3050 Quin 52.4852, -8.5141 Scariff 52.5438, -8.3215 Sixmilebridge 52.4425, -8.4647 Tim Smythe Park, Ennis Toddler 52.5118, -8.5847 Teen 52.5056, -8.5841 Tir na Nog, Shannon 52.4220, -8.5240 Tulla 52.5149, -8.4511

Miltown Malbay

Miltown Malbay, Co. Clare

WILD ATLANTIC WAY

Home of Traditional Music



Miltown Malbay is surrounded by beautiful sandy blue flag beaches and the rugged countryside of West Clare and is equidistant from Trump International Golf Links Doonbeg and the famous Lahinch Golf Courses with a nine hole links course just out the road. Excellent surfing beaches with great walks along the Cliffs to the Atlantic Roar.

Beaches are suitable for families with lifequards in attendance.

Miltown Malbay has, for many years, been synonymous with traditional music. This history ensures great music sessions all year round. Keep your ear to the door of the many pubs in town as music and dancing can

start at the drop of a hat.

July has been marked annually by the Scoil Samhradh Willie Clancy Summer School, and is the largest summer school in the world. This Market town has an excellent choice of local shops, bars & restaurants to cater for all tourists needs.



Contact Milltown Malbay Co Clare www.clare.ie

Eircode V95 DKW5: 32km west of Ennis. An ideal base for touring, the Burren, Cliffs of Moher, and Loop Head

SatNav: Latitude/Longitude 52.8558, -9.4000

Information

Miltown Malbay has enjoyed a long history of playing host to visitors from holiday makers to music students to followers of traditional Irish music. An ideal location to relax and enjoy local beaches and discover traditional music, song and dance at its best. Containing an excellent choice of Bars and a host of music venues with traditional music nightly

Host to an array of good food establishments encompassing country house cooking to four star restaurants ranging from Local BEB's to Three and Four Star Hotels

Free parking available on the street and a large Town Car Park





Scattery Island

Scattery Island, Co. Clare



Where the mighty Shannon meets the Wild Atlantic

Enjoy the unspoilt beauty of Scattery Island, home to a monastic settlement founded in the early 6th century. There are the ruins of six churches and one of the highest Round Towers in Ireland, with the unusual feature of it's door at ground level. Scattery has

suffered at the hands of many invaders including the Vikings during the early 9th century but Brian Boru later recaptured the island.

The main church on the island is Teampall Naomh Mhuire. There is

an effigy of a bishop's head on the outside of the east window of the Cathedral believed to be that of St. Senan. An exhibition of the history of the island is housed in the visitor reception building, which is situated near





OPW Visitor Centre Scattery Island, Co. Clare, V15 AD62 Tel: 087-995 8427 scatteryisland@opw.ie

www.heritageireland.ie

Located approximately one mile off Kilrush. 2.5km boat trip from Kilrush

SatNav: Latitude/Longitude 52.6350. -9.4948

Opening Times

May 21 to Sept 23 Daily 10:00-18:00h (recommended visiting times). Last admission 45 mins before closing

Admission Rates

Free of Charge (There is a separate charge for ferries to Scattery Island)

Information

Ferry Service to Island Tel: 085-250 5514 info@scatteryislandtours.com Ferry Schedule visitwww.scatteryislandtours.com

Parkina

Ample parking available at Kilrush





Vandeleur Walled Garden **& Woodland Bistro**

Kilrush, Co. Clare

WILD ATLANTIC WAY

Explore, walk, discover and feel inspired



The Vandeleur Walled Garden, Kilrush—a place of history, beauty, tranquility and energy... and a place that is excited to share its special secret with you. Once the private garden of Kilrush House, this sheltered paradise of 2.158 acres is set among 420 acres of native woodland. Many unusual and tender plants thrive in the area's uniquely western latitude microclimate and the result is

a horticultural medley of trees, flowers, plants and water features. The garden has been beautifully and imaginatively restored around the old path system. Whether you're a keen gardener, a visitor to these shores, a lover of natural beauty or simply looking for an outing with a difference—Vandeleur gives you a fascinating glimpse into the past, blended with a beautiful re-designed look for a new generation of garden lovers. If you visit with your family there is something for everyone. Children can enjoy the living willow structure and life-size Maze or follow the butterfly trail. Visit the Woodland Bistro for homemade food and the Gift Shop for that special gift.

Vandeleur Walled Garden É Woodland Bistro Killimer Road, Kilrush Co. Clare, V15 E735 Tel: 065-905 1760 info@vandeleurwalledgarden.ie www.vandeleurwalledgarden.ie

43km from Ennis on the N68. Just outside Kilrush on the N67 Killimer Road, 8km to the Shannon Ferry (Killimer-Tarbert)

SatNav: Latitude/Longitude 52.6314, -9.4765

Opening Times

7 days per week 10:00-17:00h

Admission Rates

Free entry

Information

Woodland Bistro, Plants for Sale, Gift Shop, Woodland Trails, Child friendly, Educational, Green Flag Award-Winner



Ample free parking available







Dolphin Discovery

Kilrush Marina, Co. Clare

WILD ATLANTIC WAY

Discover the Shannon Dolphins—from Kilrush



The Shannon estuary is one of the few places in Europe that is home to a resident group of bottlenose dolphins. With over 140 dolphins here in the estuary, the record of sighting dolphins is very high.

Trips depart daily from Kilrush marina onboard passenger vessel Dolphin Discovery where you'll encounter these magnificent creatures in their natural habitat while enjoying the breathtaking views of the Shannon estuary.

Experience the excitement of seeing dolphins leap clear out of

the water or swim along with the boat, where you are sure to get some amazing shots of them.

Friendly and helpful crew are onboard to make sure you have an enjoyable trip.

An excursion not to be missed on your visit to Clare!

Visiting



Dolphin Discovery Kilrush Marina, Kilrush Co. Clare, V15 AD62 Tel: 065-905 1327 info@discoverdolphins.ie www.discoverdolphins.ie

Locatio

Kilrush, 43 km from Ennis on the N68, 56 km from the Cliffs of Moher on the N67 and just 8 km from the Shannon Car Ferry at Killimer

SatNav: Latitude/Longitude 52.6355. -9.4963

Sailing Times

Sailings operate May to Sept Trip duration 2–2½ hours Daily Timetable posted on www.discoverdolphins.ie Phone for reservations

Information

Tea, coffee and snacks available at the marina to take onboard Toilet facilities onboard

arking

Extensive parking at Kilrush Marina for coaches and cars





West Coast Aqua Park

Kilrush. Co. Clare

Irelands newest and most exciting aqua park. An epic adventure for all the family to enjoy. Slide, climb and bounce your way around an inflatable obstacle course on the water! All equipment including wetsuits and buoyancy aids are included but please bring your own swimwear and towels. Onsite facilities include showers, change rooms and café.



12111113

Contact

West Coast Aqua Park Creek Lodge, The Marina, Kilrush Co. Clare, V15 PN27 Tel: 087–954 3000 info@westcoastaquapark.ie www.westcoastaquapark.ie

SatNav: Latitude/Longitude

52.6357, -9.4895

Opening Times

Open Wends May & Jun. Open Daily Jul & Aug. Please arrive 45 mins before your scheduled start time See website for other opening times

Admission Rates

Adult €22, Child (6—17years) €18 Minimum age 6 years old Family (2+2) €69, (2+3) €79

Parkina

Limited parking near reception. Plenty of free parking nearby

Kilrush

Kilrush is at the centre of a rich and diverse coastal landscape on the West Clare Peninsula. Set in the stunning seascape of the River Shannon, the islands of Hogg and Scattery and the picturesque village of Cappa, this is the perfect place to start exploring the west coast of Ireland. www.clare.ie







Clare Museum

The Riches of Clare

Ennis. Co. Clare

8,000 years of history excitingly captured



Clare is a remarkable county and the story of its people stretches back over 8,000 years. Its incredible history is excitingly captured at the Riches of Clare exhibition at the Clare Museum. Located in the beautifully restored former Convent of Mercy building, the exhibits are uniquely displayed, using the themes of earth, power, faith and water.

Over 400 artefacts of Clare origin on Ioan from the National Museum of Ireland, can be seen. These beautifully displayed artefacts, together with other collections gathered locally, original works of art, enthralling

audio-visual and interactive experiences, and dramatic images, all combine to provide an exciting glimpse into the rich history and heritage of the county.

Visiting



Contact

Clare Museum Arthur's Row, Ennis Co. Clare, V95 EC92 Tel: 065-682 3382 claremuseum@clarecoco.ie www.clarelibrary.ie

Location

Situated in Ennis Town Centre off O'Connell Square

SatNav: Latitude/Longitude 52.8441, -8.9818

Opening Times

Oct to May, Tues to Sat 09:30–13:00h & 14:00–17:30h —last admissions at 12:30 & 17:00h Jun to Sept, Mon to Sat 09:30–13:00h & 14:00–17:30h —last admissions at 12:30 & 17:00h Closed Bank Holidays & Sundays

Admission Rates

FREE. NB. Large groups should book in advance

Information

Tourist information office in the building

Parking

Public car parking nearby, access from Clonroad and in Friary off Francis Street. Free coach parking at adjacent Ennis Coach Park.







Ennis Friary

Ennis. Co. Clare

Visit the town's oldest building



This 13th century Franciscan friary, founded by the O'Briens, of Thomond who once ruled much of North Munster, has numerous 15th/16th century sculptures carved in the local hard limestone

A carved image of St. Francis carrying a cross, wearing the Franciscan habit and displaying the stigmata is evident in the nave. Under the south arch of the tower, an elaborate tracery canopy of the late 15th century was perhaps part of an ornate tomb.

A visitor to Ennis Friary can also see the sacristy, an impressive structure with ribbed, barrel-vaulted ceiling. The friary is also the burial place of the O'Brien and McMahon families—the ancient Kings of Clare.

Visiting



Contact Ennis Friary Abbey Street, Ennis Co. Clare, V95 AN28 Tel: 065-682 9100 ennisfriary@opw.ie www.heritageireland.ie

Location

Situated in the town centre of Ennis

SatNav: Latitude/Longitude 52.8459, -8.9814



Opening Times April 02 to Nov 04 Daily 10:00—18:00h

Admission Rates Adult €5 Senior/Group €4 Child/Student €3



Family €13

Information
Guided tours available of

Guided tours available on request Leaflet/Guide book: English, Irish, French, German, Italian & Spanish



Public car & coach park close to site







From the white-water rush of the Shannon to riding bikes and ponies through the emerald peace of Limerick countryside, from dazzling fireworks over King John's Castle to the delicious buzz of the Milk Market, Limerick really does cater for every mood.

Follow us







Bridge Street, Limerick City



oldest building in Limerick was founded in 1168 A.D. on the site of a palace donated by Donal Mor O'Brien, King of Munster. The cathedral is open daily and is still used today for its original purpose, as a place of worship and prayer. The cathedral offers a rich experience of treasures and Light of Life signs will guide you round and offer information about what you see.

The most prominent feature is the West Door, which tradition has it was the main entrance to the palace—the centre of government in the early medieval Viking city. See the Misericords—carved oak seats depicting monsters and other

evil). See the original altar—a large limestone slab 4m/13feet long dating from before the Reformation. Cromwellian soldiers used horses to remove the altar during their siege of the city in 1651. Although Cromwell's troops removed it, it was reinstated in the 1960s.

The Cathedral has an impressive 6 chapels—the Chapel of Saint James & Mary Magdalen; the Lady Chapel; the Chapel of the Holy Spirit; the Jebb Chapel; the O'Brien Chapel; and the Glentworth Chapel. No trip to the city is complete without visiting this historic building on the King's Island, overlooking the River Shannon.

On-site & some street parking Public car parks near by

Mon to Fri 09:00-17:00h

Last admission 30 mins before

Morning prayer 09:00h Mon, Wed, Fri & Sat. Eucharist (Holy

Communion) 10:30h Tues & Thurs

Guide booklets available in English,

French, German, Italian, Spanish &

Sat 09:00-16:00h

Sun 12:30-16:00h

Admission Rates Adult €5, Student €3.50

Child (0-10yrs) Free

Sunday worship 11:15h

Information

closina



Concerts and Recitals

Saint Mary's Cathedral has been ever-present during invasions, sieges, wars, famines and times of peace and has hosted some amazing events from Concerts and Recitals to Son et lumière sound-and-light events. This wonderful venue is available for hire.

Check the website for further details. Many events are free, while others can be booked online: www.SaintMarysCathedral.ie





King's Island

King's Island Medieval Quarter, Limerick City

Experience Medieval Limerick

The King's Island Medieval Quarter of Limerick City contains a wealth of built heritage. Nicholas Street, the city's old main street links most of the sights—Bishop's Palace, now home to Limerick Civic Trust and open to the public; and some of the remains of the Walls of Limerick.

The 13th century King John's Castle sits proudly on the bank of the Shannon and across the river is the famous Treaty Stone upon which folklore says the 1691 Treaty was signed. Limerick is often referred to as the Treaty City.

Also on Nicholas Street are the old Alms Houses and the remains of the City Exchange. which used to be the central

hub of commercial activity in Limerick, and now forms one of the boundary walls of Saint Mary's Cathedral.

Walking tours of both King's Island and other historic elements of the city are available. Enquire at the Tourist Office.



isiting

Limerick City Tourist Office 20 O'Connell Street Limerick City, V94 H9Y2 Tel: 061-317 522 www.limerick.ie

Location

Limerick City Centre. 5 mins. walk from Tourist Information Office



SatNav: Latitude/Longitude 52.6676, -8.6243

Opening Times

Cathedral, Museum and walking tours all operate various opening times. Enquire at the Tourist Office or from each attraction directly



Information

King's Island has a number of bars, restaurants, and shops to choose from

Parkina

Multi-storey car park on King's Island (Barringtons Car Park). Other nearby car parks include Grove Island and Charlotte's Quay Multi-Storey car parks



The Hunt Museum

The Custom House, Limerick City

A cabinet of curiosities



Housed in the 18th century Georgian Palladian Custom House in Limerick City. The permanent collection, has artefacts from all over the world. It is the legacy of the Hunt family, and features Irish archaeology, medieval artefacts, Greek and Roman antiques, fine art, fashion, ceramics, and Viking jewellery on three floors of the museum. Free tours and activities for kids and adults.

The fine Captains' room houses some famous paintings with works from Picasso, Gauquin, Renoir, Henry Moore, Roderic O'Connor, Jack B. Yeats and Paul Henry.

Throughout the year the Gallery exhibits a diverse range of temporary exhibitions from fashion designers,

ceramicists, printmakers and artists. This year the two blockbusters are: Best costume goes to..., Feb to Apr 2020 AND Belonging—European contemporary art including works by Sean Scully, Anish Kapoor and Marlene Dumas, Apr to Aug 2020.

Check social media @HuntMuseum or see website huntmuseum.com

The Hunt Museum Custom House, Rutland Street Limerick City, V94 EV8A Tel: 061-312 833 info@huntmuseum.com www.huntmuseum.com



Custom House Quay, Limerick City

SatNav: Latitude/Longitude 52.6664, -8.6240

Opening Times

Open year-round. Mon to Sat 10:00-17:00h; Sun 14:00-17:00h Thurs (May to Sept) 20:00h Closed Good Friday, Dec 25, Dec 26 and Ian 01

Admission Rates

Adult €7.50, Student/Child €5.50 Family €22. (€2.50 discount off general admission if you show a copy of this guide) Annual membership €50pp. Admission Free every Sun and 2 for I every Mon

Information Riverside Café and Gift Shop open to the public. Free WiFi

Parkina

Multi-storey and other car parks nearby plus coach parking











The People's Museum of Limerick

Pery Square, Limerick City

Get up close and personal with Limerick's past



The People's Museum of Limerick is a new museum at No.2 Pery Square, which aims to reflect the diverse lives of the people, buildings, and streets of the city. It showcases an eclectic and fascinating collection of

items in the care of Limerick Civic Trust. as well as artefacts that are on loan from elsewhere. A rotating series of exhibitions means that there is always something new to see. The museum is housed in a fullyrestored splendid late Georgian townhouse, which formed part of a tontine scheme in

the early nineteenth century. The walls here can talk!

Contact

The People's Museum of Limerick 2 Pery Square Limerick, V94 HF53 Tel: 087-109 5906 peoplesmuseum@limerickcivictrust.ie . www.peoplesmuseum.ie

Limerick City Centre

SatNav: Latitude/Longitude 52.6584, -8.6299

Opening Times

Open 7 days a week Mon to Wed & Fri 10:00-16:00h Thurs 10:00-21:00 Sat 10:00-17:00h Sun 13:00-17:00h

Admission Rates

Adult €5, Senior/Student €3 Child (7-18 yrs) €2, Child (U7) Free

Information

Visit website for updates of regular events

Parking

On street parking is available outside the museum's front door. Nearest parking facility is the railway station









Limerick City Gallery of Art

Perv Square. Limerick City

See the best of contemporary art



Limerick City Gallery of Art is one of the leading contemporary art galleries in Ireland and home to an important collection of Irish 18th -21st century art in all media. LCGA also holds the National Collection of Contemporary Drawing and the Michael O'Connor International Poster Collection. Artists included in the collections are

Seán Keating, Jack B. Yeats, Paul Henry, Grace Henry, Sir William Orpen, John Shinnors, George Barrett, and many more. Exhibitions from the Permanent Collection are exhibited along with the contemporary exhibitions. LCGA hosts

EVA INTERNATIONAL Ireland Biennial, and hosts various events, talks & workshops throughout the year. The gallery is housed in the Carnegie Building which is a two storey building with 650 square meters of exhibition space between the two floors & a café which looks onto the People's Park at the rear of the gallery.



Contact

Limerick City Gallery of Art Carnegie Building, Pery Square Limerick City, V94 E67F Tel: 061-310 633 artgallery@limerick.ie www.gallery.limerick.ie



Location Located in Limerick city centre overlooking Pery Square

SatNav: Latitude/Longitude 52.6590, -8.6285

Opening Times Open 7 days a week

Mon, Tues, Wed, Fri, Sat 10:00-17:00h Thurs 10:00-19:30h Sun 12:00-17:00h Closed on Bank & Public Hols



Admission Rates The gallery is a free public amenity Information

Café on-site









Milk Market Limerick

Cornmarket Row, Limerick City

Famous All-Weather Food and Variety Markets

The Milk Market is one of Ireland's oldest and most famous markets. Located on this exact courtyard in the heart of Limerick City since the 1830s. it was officially established in 1852

On Saturday the famous Food Market is filled with over 80 traders. Here you'll discover farm fresh fruit & veg, great cheeses & chutneys, just-caught fish, artisan meats, organics, delicious healthy breads, raw milk, fresh pressed juices and Honey.

On Sunday the venue is open as a family-orientated courtyard with a fantastic brunch offering in addition to boutique and vintage clothes shops, flowers and regular free Art/Record Fairs and Family Fun events

On Friday the venue is open with a number of cafes, artisan shops and independent units offering fresh and natural food produce, street food, rustic coffee shops and flowers with live music lunch sessions and more

Most events are free apart from occasional ticketed night time concerts or Charity/Speciality events



Limerick Milk Market Cornmarket Row Limerick City, V94 V9W7 Tel: 061-214 782 www.MilkMarketLimerick.ie

Located in the city centre on Cornmarket Row. near Cruises Street It is clearly marked on the Glance Visitor GuideMap to the city

SatNav: Latitude/Longitude 52.6637, -8.6219

Opening Times

Friday Café Experience: 10:00–15:00h Famous Saturday Market:

08:00-15:00h

Sunday Brunch: 11:00-15:00h Opening times for shops in the Market Square buildings vary, many operate normal hours Mon to Sun See their Facebook page or website for latest information

Information

The Market offers a superb range of produce, including delicious foods to enjoy at the market or treats to take away

Parking

On-street, multi-storey and other car parks nearby







Stonehall Wildlife Park

Kilcornan, Co. Limerick

Stonehall hosts a wide variety of rare & domestic animals, from Llamas, Alpacas, Ostriches, Emus, Rheas, & a large variety of Parrots & Birds of Prey.

Enjoy the nature trail walk.

Caters for all weather conditions. Visit the indoor pets corner, bring your picnic and enjoy the indoor play area where there are a variety of go-karts and bouncy castles for the children.



Stonehall Wildlife Park

Curraghchase, Kilcornan Co. Limerick, V94 D7E8 Tel: 061-393 940 info@stonehallvisitorfarm.ie www.stonehallwildlifepark.ie

SatNav: Latitude/Longitude 52.6080, -8.8680

Opening Times

April, May, June, Sept, Oct Sat & Sun 11:00-18:00h July & Aug. Open 7 days a week Mon to Sat 11:00-18:00h Sun 11:00-18:00h Nov to Mar closed Open Dec for Santa's Grotto

Admission Rates

Adult €9, Child €9, Family rate available Separate rate for Santa's Grotto

Parking

Parking facilities for coaches & cars



The Park covers 313 hectares of mixed woodlands, parkland and lakes around the shell of the 18th century Curragh Chase House. The area provides a rich habitat for a diverse range of animals and plants. www.coillte.ie







Bruff. Co. Limerick

One of Ireland's archaeological and historical gems

& Lakeshore Parklands



The scenic lakeshore Heritage Centre and Parklands of Lough Gur is a short drive from Limerick city. The on-site visitor centre overlooks the tranquil water and hosts a modern interactive exhibition that captures the story of the unique environmental and archaeological treasures that can be found within the sprawling grounds. Home to Ireland's oldest and largest

stone circle and only expansive lake in Limerick, Lough Gur offers an ideal location for a brisk nature walk throughout the year and a

picnic during the summer time.

Children will enjoy exploring the homeplace of Lough Gur fairies. They can also hunt for all native Irish tree species that are cleverly mapped out on a Tricky Tree Trail.

Lough Gur Heritage Centre offers a wide range of guided or self quided tours.

€1 off admission price on presentation of this quide.



Lough Gur Heritage Centre E Lakeshore Parklands, Lough Gur Bruff, Co. Limerick, V35 ED96 Tel: 061-385 186 info@loughgur.com

www.loughgur.com

Location

From Limerick City follow R512 (Kilmallock Road) south 21km through Ballyneety village. First left after Reardons Pub in Holycross

SatNav: Latitude/Longitude 52.5233. -8.5203

Opening Times

Heritage Centre: Mon to Fri 10:00-17:00h. Sat & Sun 12:00-18:00h Go to www.loughgur.com for extended opening times Winter opening hours: Mon to Fri 10:00-16:00h Sat & Sun 12:00-16:00h

Admission Rates

Adult €5, Child €3 Senior/Student €4, Family €15 Show this guide for €1 off entry

Information

Guided tours available. Tea/Coffee light refreshments available Fairy Trail and Tree Trail

Parkina

Coach and Car parking available







Desmond Castle Newcastle West

Newcastle West. Co. Limerick

Step back in time



This is a unique heritage attraction located in the centre of Newcastle West-a Co Limerick town located on the N21 between Limerick City and Killarney, Co.Kerry. Desmond Hall Newcastle West was built by the Fitzgeralds (Earl of Desmond) in the 1200's. It is an imposing two-storey structure and was used by the Earls of Desmond for banqueting and entertainment. It has a fascinating history; having survived battes, sieges and rebellions.

The hall, vaulted lower chamber

and adjoining tower were all constructed during the 15th century (the hall and chamber were built on the remains of a 13th century structure of similar size). Its restored medieval features include an oak musicians' gallery and a limestone hooded fireplace.

Desmond Castle Newcastle West The Square, Newcastle West Co. Limerick, V42 YD76 Tel: 069-77408 desmondhall@opw.ie www.heritageireland.ie

Location

Situated in the town centre of Newcastle West

SatNav: Latitude/Longitude 52.4506, -9.0607

Opening Times Apr 23 to Sept 02

Daily 10:00-18:00h Last admission 45 mins before



Admission Rates Free of Charae

Information Admission by guided tour only Partial access for visitors with disabilities



Parkina

Parking available close to site





Adare Heritage Centre

Adare, Co. Limerick

Ireland's prettiest village



Adare Heritage Centre open all year round, houses a number of outlets including:

Adare Historical Exhibition

Journey through the historical exhibition, a reconstruction of Adare's unique past. The story is told through model re-enactments with storytelling in English.

Adare Woollens Ltd Traditional Irish woollens & knitwear.

Black Abbey Crafts Extensive range of Irish crafts & gifts.

Currans Heraldry The family crest experts with a database of 120,000 Irish, British, & European names.

Desmond Castle Tours Visit a 13th century Norman Castle. Guided Tours from June to Sept. A shuttle bus takes you from the Heritage Centre to the historical site. Enquires to Adare Heritage Centre. Walking Tours also available on request.

The Dovecote Restaurant Authentic home cooked food open all day.

Tourist Information Point

A selection of gifts & souvenirs, information & assistance.



Adare Heritage Centre

Main Street, Adare Co. Limerick, V94 DWV7 Tel: 061-396 666 info@adareheritagecentre.ie www.adareheritagecentre.ie

Location

Main Street, Adare

SatNav: Latitude/Longitude 52.5647, -8.7900

Opening Times

Open daily 09:00-18:00h Summer Open daily 09:00-17:00h Winter

Admission Rates

Free admission to historical exhibition Castle Tour: Adult €10

Senior/Student €8 Family Ticket €20 June to Sept. Other times by special arrangement

Information

Craft & Gift Shopping, Heraldry, Restaurant, Tourist Information & **Toilet Facilities**

Convenient Free Car & Coach parking at the rear of the Adare Heritage Centre









Foynes Heritage Town

Fovnes, Co. Limerick



Located on the scenic N69 driving route.



Foynes is a Discovery Point on the Wild Atlantic Way and is part of the N69 Coastal Driving route (Limerick to Kerry). This busy seaport was Ireland's first transatlantic airport from 1939-1947. Foynes was where the first transatlantic passenger flights from the United States arrived in 1939, and it was in

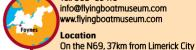
Foynes in 1943 that Chef Joe Sheridan invented the world's most famous drink "Irish Coffee".

There is a kids playground in the centre of the village and wooded & coastal walks in the



Contact

Foynes Flying Boat & Maritime Museum Heritage Centre, Foynes, Co. Limerick, V94 T6C1 Tel: 069-65416 info@flyingboatmuseum.com



www.flyingboatmuseum.com

SatNav: Latitude/Longitude 52.6115, -9.1097



Information A range of restaurants and shops available



Ample parking available



Foynes Flying Boat & Maritime Museum

Foynes, Co. Limerick









Featuring Maureen O'Hara Exhibition



The award winning Foynes Flying Boat & Maritime CERTIFICATE of EXCELLENCE Museum excitingly 00 captures the unique story tripadviso of how Foynes was once the centre of the aviation world through a comprehensive range of informative displays & interactive exhibits. Walk in the footsteps of JFK, Bob Hope, Eleanor Roosevelt and many other dignitaries, movie stars & refugees who landed in Foynes during World War II. Visitors have a once in a lifetime opportunity to board the world's only Boeing 314 Flying Boat and to try their hand at

being a pilot on our flight simulators.

New Maureen O'Hara Exhibition is dedicated

to preserving the memory of Ireland's most famous movie star. It showcases a treasure trove of her personal and movie memorabilia including the iconic grey tweed jacket from The Quiet Man' & her Oscar.

Foynes is nestled along the banks of the Shannon Estuary, a recommended **Wild Atlantic Way Discovery Point**.

Visiting

Contact

Foynes Flying Boat & Maritime Museum Foynes, Co. Limerick, V94 T6C1 Tel: 069-65416

Tel: 069-65416 info@flyingboatmuseum.com www.flyingboatmuseum.com

Location

On N69, 37 km from Limerick City and 64 km from Tralee

SatNav: Latitude/Longitude 52.6115. -9.1097

Opening Times

Mid-Mar to Mid-Nov 09:30–17:00h June, July & Aug 09:30–18:00h Open Daily on above dates Last entry 1 hour before closing

Admission Rates

Adult €12, Child €6 (Under 5 free) Family(2+4) €30, Senior/Student €10 Group Rates Available

Information

Tourist Information Point Visit the New Irish Coffee Lounge 1940s style Restaurant (O'Regan's) Gift shop carrying an exciting range of unique giftware

Parking

Ample car and coach parking








Birthplace of Irish Coffee

Step back in time to 1943 & watch a 3D Holographic show recreating the night Chef Joe Sheridan invented Irish Coffee. Enjoy an Irish Coffee in O'Regan's Restaurant which offers home baked cuisine in a beautiful 1940's setting. Explore the history of the River Shannon by visiting the Maritime Museum & savour the panoramic views of the Shannon Estuary from the top of the Control Tower.





Festivals



Limerick Riverfest

Limerick City Olst-04th May 2020

Whether you are a foodie, a fun runner, a watersport thrill seeker or just looking for a laid-back fun filled family day out then Limerick is the place to be on Riverfest Weekend.

www.limerick.ie



Burren Slow Food Festival

The Burren, Co. Clare 15th-17th May 2020

Immerse yourself in the culinary delights of the Burren Region on this weekend where cookery demos, artisan food producer: and farmers markets await you.

www.burren.ie



Killaloe Chamber Music Festival

Killaloe. Co. Clare 04th-07th Jun 2020

Four days of stunning music-making, performed by the fines of Irish and International musicians in the picturesque town of Killaloe

www.killaloemusicfestival.com



Doolin Folk Festival

Doolin. Co. Clare 12th-14th Jun 2020

The Doolin Folk Festival presents powerful music in an intimate setting and ensures that audiences and musicians can feel at one and just enjoy the communal spirit.

www.clare.ie



Limerick Garden Festival

Limerick City 21st Jun 2020

This festival takes place in Limerick Milk Market and features over 50 traders offering plant, garden and food delights as well as all-day garden expert talks.

www.limerick.ie





Limerick Pride Festival

the region or simply kick back and listen to music from the most talented musicians, you've come to the right place!!

Limerick City O6th-12th Jul 2020

Limerick Pride Festival offers a range of events such as support meetings, workshops, music and club nights promoting diversity and equality.

www.limerick.ie



Birr Vintage Week & Arts Festival

Birr, Co. Offaly O2nd-10th Aug 2020

Turn back time in the beautiful Georgian heritage town of Biri and enjoy a dynamic range of vintage and modern events for all ages during the Annual Birr Vintage Week & Arts Festival.

www.birrvintageweek.com



Tullamore Show

Tullamore, Co. Offaly 09th Aug 2020

Come along to one of Irelands premier agricultural events. Showcasing the finest livestock and offering over 700 trade stands, it is Irelands largest one day show attracting approx. 60,000 visitors in recent years.

www.tullamoreshow.com



Lisdoonvarna Matchmaking Festival

Lisdoonvarna, Co. Clare O4th-30th Sep 2020

This festival is over 160 years old and attracts up to 60,000 people from all over the world. Music and "craic" all day through with third generation matchmaker Willie Daly available to bring hopeful singles together.

www.matchmakerireland.com




OFFline Film Festival

Birr. Co. Offalv 07th-11th Oct 2020

OFFline Film Festival is an exciting event for film lovers and makers alike. Irish and international films are screened in an array of quirky venues around the town to enthusiastic audiences.

www.offlinefilmfestival.com



Blue Flag Beaches



Lahinch

Lahinch, Co. Clare, Sat Nav 52,9336,-9,3478

restaurants and activity providers all waiting to welcome you.



Fanore

Fanore, Co. Clare, Sat Nav 53,1173, -9,2893



Kilkee

Kilkee, Co. Clare. Sat Nav 52.6785,-9.6534



Cappa

Kilrush, Co. Clare. Sat Nav 52.6277,-9.5014



White Strand
Miltown Malbay, Co. Clare. Sat Nav 52.8111,-9.5428



The Blue Flag is an international award for beach excellence presented to beaches which have excellent water quality and meet other specified criteria including environmental management, litter control and education. With several beaches in the region meeting this standard, why not take some time out to explore the stunning coastline.



Doonbeg, Co. Clare. Sat Nav 52.7484,-9.5678

by rugged cliffs and is highly popular during high season for its



Spanish Point Spanish Point, Co. Clare. Sat Nav 52.8426,-9.4330

Located between Miltown Malbay and Quilty this beach offers



Ballycuggeran

Twomilegate, Co. Clare. Sat Nav 52.8367,-8.4681



Mountshannon

Mountshannon, Co. Clare. Sat Nav 52.9295,-8.4303



Ireland's Shannon Region has fantastic family fun activities. Here are some for you to choose from.



Fairy Woods Castleconnell

Castleconnell, Limerick

Let your imagination take you on a journey like no other! As you stroll through these woods keep your eyes peeled for the woodland fairies Dixie and Pixie and their colourful fairy houses.

www.limerick.ie



The Clare Glens

Limerick/Tipperary

If you are looking to be at one with nature then this is the place for you! With breath taking scenery, loop walks, numerous waterfalls and wild dense forestry this region offers tranquility and calm to all who visit.

www.limerick.ie



Croghan Hill

Bog of Allen, Co. Offalv

Croghan Hill is the remains of an extinct volcano and rises from the Bog of Allen in County Offaly. Offering extensive views of the surrounding midland counties, it is an ideal location for a short walk or picnic.

www.mountainviews.ie/summit/1017



The Fairy Trail

Lough Boora, Co. Offaly

Discover fairy avenue in Lough Boora—home to 14 fairies, each of whom brings something special to the park.

For more information visit www.loughboora.com



Kilkee Habitat Trail

Kilkee, Co. Clare

Get those walking shoes on and head to the cliffs where you can learn of and admire the many diverse wildlife habitats of Kilkee, a postcard perfect seaside village on the Wild Atlantic Way.

www.kilkee.ie



A–Z Index

Ref Attraction	See page
50 Adare Heritage Centre	40
22 Aillwee Cave & Birds of Prey Educational Centre	22/23
10 Ballina Killaloe	16
6 Birr Castle Gardens & Science Centre	10
Birr Heritage Town	11
2 The Burren Centre	21
3 Burren Smokehouse	25
24 Caherconnell Fort	24
② Clare Heritage & Genealogy Centre	20
39 Clare Museum	33
② Cliffs of Moher Visitor Experience	27
49 Desmond Castle Newcastle West	39
1 Discover Lough Derg	18/19
3 Dolphin Discovery	32
32 Dolphinwatch	29
② Doolin Cave	25
23 Doolin Ferry Co—Bill O'Brien's	26
2 Doolin2Aran Ferries	26
40 Ennis Friary	33
52 Foynes Flying Boat & Maritime Museum	41
5) Foynes Heritage Town	40
45 The Great Outdoors	9
Holycross Abbey	11
43 The Hunt Museum	36
1 John Hanly & Co. Ltd	13
42 King's Island	36
45 Limerick City Gallery of Art	37
3 Loop Head Lighthouse	29
2 Lorrha Monastic Village	13

Def Alleredian	
Ref Attraction S 15 Lough Derg Blueway	See page 16
48 Lough Gur Heritage Centre	
& Lakeshore Parklands	39
46 Milk Market Limerick	38
4 Miltown Malbay	30
3 Moher Hill Open Farm	28
(B) Mountshannon	15
10 Nenagh	12
O'Briensbridge Village	15
44 The People's Museum of Limerick	37
19 Portumna	20
23 Poulnabrone Dolmen	24
30 The Rock Shop	28
Roscrea Heritage Centre	11
4) Saint Mary's Cathedral	35
35 Scattery Island Centre	31
1 The Shannon Estuary Way	7
2 Shannon Ferry	7
Special Discoveries—Blue Flag Beaches	44/45
Special Discoveries—Festivals	42/43
Special Discoveries—Fantastic Family Fun	46
4 Stonehall Wildlife Park	38
3 Tullamore D.E.W. Visitor Centre	9
30 Vandeleur Walled Garden & Woodland Bistro	31
Visit East Clare	17
38 West Coast Aqua Park	32
Ireland's Shannon Region Map of Attractions	4/5









CLICK & COLLECT

25 MAINGUARD ST. GALWAY © 091 562 310

2 GRAFTON ST. DUBLIN 2 © 01 607 4018

WWW.THECLADDAGH.COM

LEGEND of the CLADDAGH RING

VISITOR CENTRE GALWAY



CLADDAGH RING VISITOR CENTRE AND WORKSHOP

Learn about the origins of Galway's iconic Claddagh ring which dates back over 300 years. Come and see where the Authentic Claddagh Ring is made.

26 SHOP STREET, GALWAY.